# Development of Solar Tracking System for Domestic Application

Ву

#### MOHAMAD SHAWARI BIN ABU BAKAR

#### FINAL REPORT

Submitted to the Electrical & Electronics Engineering Programme in Partial Fulfillment of the Requirements

for the Degree

Bachelor of Engineering (Hons)

(Electrical & Electronics Engineering)

Universiti Teknologi PETRONAS

Bandar Seri Iskandar

31750 Tronoh

Perak Darul Ridzuan

© Copyright 2011

by

Mohamad Shawari Bin Abu Bakar, 2011

#### CERTIFICATION OF APPROVAL

# Development of Solar Tracking System for Domestic Application

By

#### MOHAMAD SHAWARI BIN ABU BAKAR

A project dissertation submitted to the

Electrical & Electronics Engineering Programme

Universiti Teknologi PETRONAS

in partial fulfilment of the requirement for the

Bachelor of Engineering (Hons)

(Electrical & Electronics Engineering)

Approved by,

ASSOC, PROF. DR. BALBIR SINGH Senior Manager

Addense Central Services

(Assoc. Prof. Dr.Balbil Singh Mahinder Singh)

**Project Supervisor** 

UNIVERSITI TEKNOLOGI PETRONAS

TRONOH, PERAK

May 2011

#### **CERTIFICATION OF ORIGINALITY**

This is to certify that I am responsible for the work submitted in this project, that the original work is my own except as specified in the references and acknowledgements, and that the original work contained herein have not been undertaken or done by unspecified sources or persons.

Mohamad Shawari Bin Abu Bakar

#### ABSTRACT -

The highly volatile prices fossil fuel currently creates an opportunity for the development of alternative approaches in electricity generation. Comprehensive and concerted efforts are focused at developing SEGS (Solar Electricity Generation System). One of the challenges faced by SEGS is the apparent trajectory of the sun. Often, SEGS designers use standard testing condition, whereby the level of solar insolation is taken to be a constant value of 1000 W/m². The fact remains that the only constant value of solar insolation occurs just outside the earth atmosphere, where the value of 1353 W/m² is declared as solar constant. This value drops significantly as the solar radiation passes through the atmosphere, where the typical range is between 150 W/m² and 1000 W/m². The aim of this project is to address the apparent trajectory of the sun. A novel design of the sun tracker has been tested and is able to do two-axis tracking for photovoltaic based SEGS.

#### **ACKNOWLEDGEMENTS**

All praise to Allah the Almighty, which have helped and guided me in completing my Final Year Project.

First and foremost, my deepest gratitude goes to my mother for her support and love.

My highest appreciation goes to all staffs in Universiti Teknologi Petronas for their commitment and cooperation in creating this course successful which is beyond my expectation.

Special thanks to Assoc. Prof. Dr. Balbir Singh Mahinder Singh as my supervisor for his supervision from my first proposal until the presentation day. He has constantly provided valuable guidance and advice which has motivated me to contribute my fullest towards this project.

Last but not least thanks to all that involve directly or indirectly in the development of my project 'Development of Solar Tracking System for Domestic Application'.

Thank you.

### TABLE OF CONTENTS

ABSTRACT	iii
ACKNOWLEDGEMENTS	iv
LIST OF FIGURES	viii
LIST OF TABLES.	X
CHAPTER 1: INTRODUCTION	1
1.1 Background of Study	1
1.2 Problem Statement	2
1.3 The Objectives	2
1.4 Scope Of Study	3
CHAPTER 2: LITERATURE REVIEW	4
2.1 Energy from the Sun	4
2.2 Solar Geometry	6
2.2.1 Earth motions and Declination	6
2.2.2 Sun Position	8
2.2.3 Solar Radiation on a Titled Surface	10
2.3 Solar Collector	11
2.3.1 Photovoltaic Effects - Method for Producing Electricity	11
2.3.2 The Silicon Solar Cells	12
2.3.3 Dye-Sensitized Solar Cells	13
2.4 Solar Trackers	13
CHAPTER 3: METHODOLOGY	16
3.1 Project Flow	16
3.2 Design Approach.	17

3.3 Mechanical Design	17
3.4 Electrical and Electronic Design	18
3.4.1 Basic Control for Turning Direction and Position of DC  Motor	19
3.4.2 Servo System -To Control Turning Direction and Position of DC Motor	20
3.4.3 Design a Servo System with Input from 555 Timer	21
3.4.4 Servo System with Input from 555 Timer and Sensor (LDRs)	23
3.5 Tool/Equipment Requirements	25
3.5.1 Sensors - Light Dependent Resistor	25
3.5.2 Actuator – Servo Motor	26
3.5.3 Servo Driver - ESKY EK2-0907	27
3.6 Software Requirements	27
3.6.1 Microsoft Excel	27
3.6.2 Google SketchUp	27
3.7 Prototyping	28
CHAPTER 4: RESULT AND DISCUSSION	32
4.1 Analysis on Earth-Sun Geometry at UTP for Year 2011	32
4.1.1 Solar Insolation at Universiti Teknologi Petronas	32
4.1.2 Solar Calculations for 1 Day at Universiti Teknologi Petronas	33
4.1.3 Solar Calculations for 1 Year at Universiti Teknologi Petronas	35
4.2 Achievements	36
CHAPTER 5: CONCLUSION AND RECOMMENDATION	37
5.1 Conclusion	37
5.2 Recommendation	37
REFERENCES	38

APPENDIC	ES	39
	APPENDIX A: Solar Insolation at Universiti Teknologi Petronas	40
	APPENDIX B: Solar Calculations for 1 Day at Universiti Teknologi Petronas	43
	APPENDIX C: Solar Calculations for 1 Year at Universiti Teknologi Petronas	47
	APPENDIX D: M51660L	52
	APPENDIX E: GANTT CHART	56

## LIST OF FIGURES

Figure 1: Breakdown of Solar Energy at Typical Clear Sky	5
Figure 2: Earth Rotation.	6
Figure 3: Earth Revolution.	7
Figure 4: Earth Declination vs. Time	7
Figure 5: Sun Apparent Position	8
Figure 6: Solar Radiation on a Titled Surface.	10
Figure 7: Photovoltaic Effect.	11
Figure 8: 1-Axis Tracker	14
Figure 9: 2-Axis Tracker	14
Figure 10: AZ-125 and AZ-225 Tracker	15
Figure 11: Project Flow Chart	16
Figure 12: 2-Axis Tilt	17
Figure 13: Rotate-Tilt	17
Figure 14: Mechanical Structure.	18
Figure 15: H-Bridge.	19
Figure 16: Controlling Motor Position using FEEDBACK Method	19
Figure 17: Block Diagram of Position Servo	20
Figure 18: Servo System Control Circuit.	21
Figure 19: Servo Driver Circuit.	22
Figure 20: Parallel LDRs to 'PWM Size Adjuster' Potential Resistor	23
Figure 21: Parallel LDRs to 'FEEDBACK' Potential Resistor	23
Figure 22: Motor Control Flow Chart	25
Figure 23: Light Dependent Resistor	26
Figure 24: Servo Motor	26

Figure 25: Servo Driver.	27
Figure 26: Prototype	29
Figure 27: Prototype Circuit Diagram	29
Figure 28: Solar Insolation vs. Time.	32
Figure 29: Elevation/Azimuth vs. Time	33
Figure 30: Earth Declination vs. Time	34
Figure 31: Sunlight Duration vs. Time	35
Figure 32: Sunrise and Sunset.	35

# CHAPTER 1 INTRODUCTION

#### 1.1 Background of Study

The highly volatile prices fossil fuel currently creates an opportunity for the development of alternative approaches in electricity generation. The Five-Fuel policy development under 8<sup>th</sup> Malaysia Plan is aimed at promoting the use of renewable energy especially for electricity generation <sup>[1]</sup>. This policy shows a concrete support from Malaysian government in realizing the objective of renewable energy.

Today, solar energy is increasingly becoming an important source of renewable energy. Comprehensive and concerted efforts are focused at developing solar Electricity Generation System (SEGS). Practically, solar energy is captured by solar collector through Photovoltaic effects. However, difficulty with solar collector is that they are static, while the sun is not. As the result, the sun does not always strike the solar collector in such a way as to maximize solar energy generation. This happens especially in the morning or late afternoon; when the sun's angle relative to earth decreases.

#### 1.2 Problem Statement

The cost for developing and implementing SEGS is relatively on the higher side at the moment. Maximization for the energy generation by SEGS is important to gauge the system efficiency relative to it cost. The amount of energy generated by the SEGS depends upon the amount of solar radiation on the solar collector. In simple explanation, extra solar radiation on the solar collector means extra energy generation.

Apparent trajectory of sun daily change and different depend on the direction of the collector aimed, time of the year, position on the earth, altitude and the area of the collector set up. Due to the intermittent input of solar radiation, it is therefore necessary to optimize orientation and tilt of the solar collector towards the sun for optimum electrical power generation.

#### 1.3 The Objectives

The objectives of this project are:

- To carry out a simulation study on solar geometry.
- To design a suitable and cost effective solar tracker for domestic use.

### 1.4 Scope of Study

Mainly, the project will be covering the SEGS system. However, as the problem is defined come from the input, the project will be focusing more on the input of SEGS system.

The study of this project covers the following:

- Analysis on Earth-Sun geometry at University Teknologi Petronas (UTP) for year 2011.
- Development of a suitable and cost effective solar tracker for domestic application.
- Design and Construction of cost effective solar tracker prototype.

## CHAPTER 2 LITERATURE REVIEW

#### 2.1 Energy from the Sun

Solar energy is the energy from the sun. The sun is a gigantic ball of hydrogen and helium gas. Extraordinary pressure inside the sun causes the core of two hydrogen atoms to fuse and producing a helium atom in a process called fusion. During fusion, nuclear energy is converted to thermal and radiation energy. Radiation energy is emitted from the sun in all directions and reaches earth [2].

Radiant energy is the energy in electromagnetic waves or radiation. Radiant energies are microwave, infrared, visible light, Ultraviolet, x-ray, gamma ray and others. These rays have different amounts of energy depends on their wavelength. A shorter wavelength radiant will contain more energy compared to a longer wavelength radiant [2].

With an average distance of  $1.5 \times 10^8$  kilometers between the earth and the sun, solar radiation reaching the earth's atmosphere at a rate of 1353 Watt/square meter (W/m<sup>2</sup>). About half of the energy from the sun is absorbed by water and land mass, while the rest is re-emitting back to the space. Earth receives sunlight in 174 PetaWatts on atmosphere at a particular time. Averagely, atmospheric conditions (clouds, dust and pollutant) will reduce the solar radiation. Total solar energy available to the earth in average is about 3850 ZettaJoules (ZJ) per year  $^{\{2\}}$ .

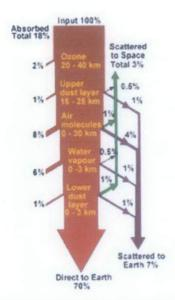


Figure 1: Breakdown of Solar Energy at Typical Clear Sky [2].

Total instantaneous solar radiation (global irradiance) on a horizontal surface consists of beam radiation and diffuse radiation. On a clear day, about 10% of the total incident solar radiation is diffuse [2].

$$I_G = I_{DIRECT} + I_{DIFFUSE} = 1.1I_{DIRECT}$$

where,

The beam radiation is influenced by the altitude of the location, it can be found using the following formula [2]:

$$I_{DIRECT} = 1.353[(1-0.14h)0.7^{AM^{0.678}} + 0.14h]$$

'h' is the height above the sea level in kilometers.

The air mass can be found using the following formula:

$$AM = \frac{1}{\cos\theta + 0.50572(96.07995 - \theta)^{-1.6364}}$$

and ' $\theta$ ' is the zenith angle ( $90^{\circ}$  – Elevation angle)

In Malaysia, clouds are the main reason for lower input to the SEGS. The average diffuse radiation in Malaysia is about 40% of the direct component. Sunlight obstacle such as clouds, dusts and pollutants cannot be eliminated and the transient of

global irradiance in Malaysia because of atmospheric conditions seem to be the biggest challenge for SEGS.

To prove that solar insolation is influenced by the atmospheric condition, the solar insolation data is taken for UTP on 5<sup>th</sup> January 2011. Full data analysis will be discussed in CHAPTER 4 under solar geometry analysis.

#### 2.2 Solar Geometry

In order to track the sun throughout the day, there should be known geometric relationships between earth and sun. From a fixed location on earth, the sun appears to move at the sky. The apparent motion of the sun daily change and different by the rotation of the earth about its axis and it changes the angle at which the sunlight will strike the earth.

#### 2.2.1 Earth Motions and Declination

Earth has two Principal Motions [3]:

 Rotation - each day the earth rotates on its own axis. This rotation gives us day and night which are 24 hour to complete a rotation.



Figure 2: Earth Rotation [3].

 Revolution - As the earth rotates, it also revolves around the sun in an elliptical orbit in about 365¼ days (1 year) to complete an orbit.

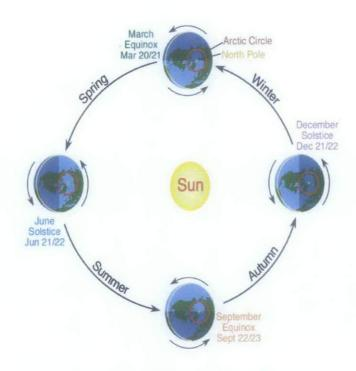


Figure 3: Earth Revolution [3].

During the motions, the earth also decline each day. Earth declination angle is measured from the slope perpendicular to the rays of the sun. This declination angle is 0° in March and September while it reach maximum in June (23.45°) and minimum in December (-23.45°) [3].

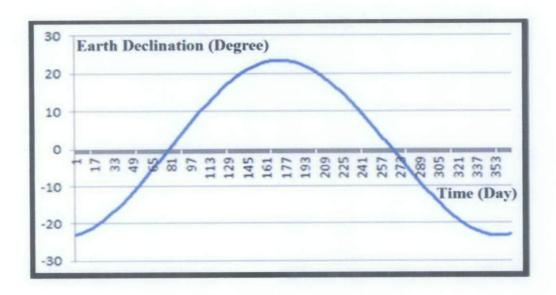


Figure 4: Earth Declination vs. Time.

The earth declination angle can be found using equation:

$$\delta = 23.45^{\circ} \sin[\frac{360}{365}(d + 284)]))$$

where, ' $d^3$  is the day number counted as 1 = J anuary  $1, \overline{2} = J$  anuary  $\overline{2}$  and so on.

#### 2.2.2 Sun Position

The main idea of Sun Position is to determine the apparent position of the sun from the earth. For the apparent sun position here, calculation is required for Elevation angle and Azimuth angle.

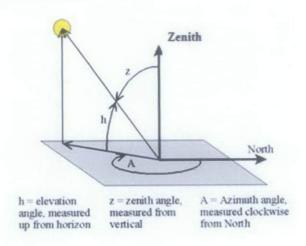


Figure 5: Sun Apparent Position

The Elevation angle (used interchangeably with altitude angle) is the angular height of the sun in the sky measured from the horizontal (zenith). The Azimuth angle is the compass direction from which the sunlight is coming [2].

The Elevation can be found using the following formula [2]:

*Elevation*,  $\alpha = \sin^{-1}[\sin \delta \sin \varphi + \cos \delta \cos \varphi \cos(HRA)]$ 

and the Azimuth can be found using the following formula [2]:

$$Azimuth = \cos^{-1}\left[\frac{\sin \delta \cos \phi - \cos \delta \sin \phi \cos(HRA)}{\cos \alpha}\right]$$

where,

The declination angle, 
$$\delta = 23.45^{\circ} \sin[\frac{360}{365}(d+284)])$$

'd' is the day number counted as 1 = January 1,  $\bar{2} = January 2$  and so on.

'φ' or 'ø' is the position's latitude, it can be found using GPS device.

The hour angle,  $HRA = 15^{\circ}(LST - 12)$ 

The local solar time, 
$$LST = LT + \frac{TC}{60}$$

The 'LT' is position local time.

The time correction, TC = 4(Longitude - LSTM) + EoT

The position's longitude can be found using GPS device.

The local standard time meridian,  $LSTM = 15^{\circ}.\Delta T_{GMT}$ 

The  $\Delta T_{GMT}$  is the difference of the local time (LT) from Greenwich Mean Time (GMT) in hours.

The equation of time,  $EoT = 9.87 \sin(2B) - 7.53 \cos(B) - 1.5 \sin(B)$ 

and 'B' (in degrees), 
$$B = \frac{360}{365}(d - 81)$$

Based on the equation defined, both calculation for Elevation and Azimuth need time and location (latitude and longitude) input. Different value for the time and the location will yield a different Elevation and Azimuth. Thus, the apparent position

of the sun from the earth is discovered to be different at different time or at different position.

Next, using these equations, the analysis on Earth-Sun geometry at UTP for year 2011 will be done. The result is discussed in CHAPTER 4 and full simulation results are attached in APPENDIX A and APPENDIX B.

#### 2.2.3 Solar Radiation on a Titled Surface

By using the Elevation angle and Azimuth angle from *Sun Position* calculation before; there is a relationship between the apparent sun position and power generation by the solar collector.

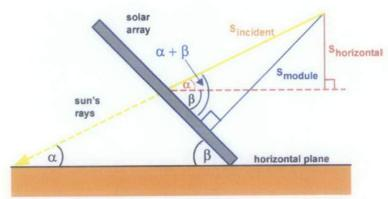


Figure 6: Solar Radiation on a Titled Surface [2].

The  $S_{module}$  is the maximum power the collector can get from the sunlight ( $S_{incident}$ ), it can be found using the following formula <sup>[2]</sup>:

$$S_{\text{module}} = S_{\text{incident}} \sin(\alpha + \beta)$$

When to relate solar radiation on a tilt surface with solar Elevation and solar Azimuth, use [2]:

$$S_{\text{module}} = S_{\text{incident}}[\cos\alpha\sin\beta(\psi - \Theta) + \sin\alpha\cos\beta]$$

where, ' $\alpha$ ' is the Elevation angle, ' $\Theta$ ' is the Azimuth angle, ' $\beta$ ' is the module tilt angle and ' $\Psi$ ' = 0° at north hemisphere and in the northern hemisphere ' $\Psi$ ' = 180°.

Here, for maximum power generation, the collector has to be tilted at

$$\alpha + \beta = 90^{\circ}$$
, to yield  $S_{\text{module}} = S_{\text{incident}}$ 

From above relationship, the power receive by solar collector is directly related to the angle between the solar collector and the sunlight. As the apparent position of the sun from the earth is different for specific time and position, there should be a different tilt angle for the solar collector at specific time and position on earth too. This is the root solution to maximize the energy generated by SEGS by ensuring  $S_{\text{module}} = S_{\text{incident}}$ . To adjust tilt angle  $\alpha + \beta = 90^{\circ}$  automatically, solar tracker implementation is needed.

#### 2.3 Solar Collector

One more important factor that influences the efficiency of SEGS is type of photovoltaic (PV) cells used. Performance of PV cells depends on specific properties and chemical structure of the solar cells. In order to maximize the SEGS generation, high efficiency PV cells should be selected. However, for high efficiency PV cells, extra cost need to be invested. In this project, the cost of fabricating a particular solar cell structure must be taken into consideration to ensure a suitable and cost effective SEGS can be build.

#### 2.3.1 Photovoltaic Effects - Method for Producing Electricity

Photovoltaic is known as a method for producing electricity using solar cells to convert solar energy into electrical power. PV effect refers to light photons knocking solar cell electrons into a higher state of energy to create electricity [2].

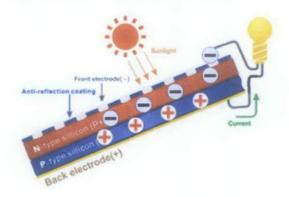


Figure 7: Photovoltaic Effect [4].

Sunlight composed packets of photons. This sunlight contains different amounts of energy in accordance with spectrum wavelengths of the sun. When photons strike on solar cells, they may be reflected or absorbed, or they may pass through. Absorbing photons produce electricity. PV generally consists of two areas that are thin, the n-type and p-type. Carrier collection of light emitted by PN junction causes the movement of electrons to the n-type side and holes into the side of p-junction [2].

As an open circuit, the carrier is prevented to leave the solar cell, the collection of carriers generated by sunlight cause an increase in the number of electrons in the n-type side and a similar increase of hole in the p-type side. Separation of charge causes the creation of electric field. In the short circuit, minority carrier concentrations on both sides increase drastically and so the drift current. The movement of electrons is a current which generate the voltage.

#### 2.3.2 The Silicon Solar Cells

There are three types of silicon used in silicon solar cells based. Each of it has a specific properties and chemical structure <sup>[5]</sup>.

Mono-crystalline Silicon: It is the most expensive solar cells; the ordered crystal structure which is obtained by a very slow growth of crystals. This solar cell's efficiency is high due to uniform orientation of the atoms [5].

Polycrystalline Silicon: It is the second most expensive solar cells; the ordered crystal structure which is obtained can grow faster than Mono-crystalline Silicon. This solar cell's efficiency is lower than Mono-crystalline Silicon due to random orientation of the atoms <sup>[5]</sup>.

Amorphous Silicon: It is the cheap solar cells; the ordered crystal structure which is obtained can grow faster than Polycrystalline Silicon. This solar cell's efficiency is lower than Polycrystalline Silicon due to very random orientation of the atoms [5].

#### 2.3.3 Dye-Sensitized Solar Cells

Dye-sensitized solar cells are innovative solar cell that mimics photosynthesis in plants. These cells have much potential because they can be made and produced with cheap materials. Unlike traditional solar cells, dye sensitive cells work effectively in low light conditions and less vulnerable to loss of energy to heat <sup>[5]</sup>.

Based on four type PV cells discussed as above, the best solar collector to be used to maximize the SEGS generation is made from Mono-crystalline Silicon. Even though, the cell is costly, the efficiency should be considered first because SEGS is lack in efficiency.

#### 2.4 Solar Trackers

A solar tracker is a generic term used to describe the various devices oriented towards the sun. In standard, solar tracking application is used to minimize the incidence angle between the sunlight and the solar collector. This will increase the amount of energy generated from the tracked solar collector compared to fix installed solar collector [6].

There are mainly two type of solar tracker:

Single Axis Trackers: Single axis tracker has one degree of freedom that act as the axis of spin <sup>[6]</sup>. Three common implementation of single axis tracking are Horizontal Single Axis Trackers, Vertical Single Axis Trackers and Tilted Single Axis Trackers <sup>[6]</sup>. Rated output energy generation is 20%-30% more than fixed solar collector <sup>[7]</sup>.



Figure 8: 1-Axis Tracker [8].

Dual Axis Trackers: Dual axis tracker has two degree of freedom that act as the axis of spin <sup>[6]</sup>. This axis is normal to each other <sup>[6]</sup>. Two common implementations of dual axis trackers are Tip - Tilt trackers and Azimuth-Altitude trackers <sup>[6]</sup>, Rated output energy generation is 30%-40% more than fixed solar collector <sup>[7]</sup>.

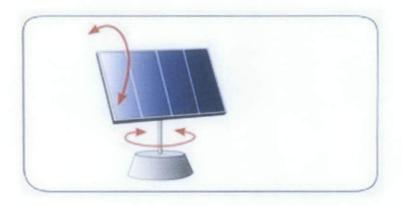


Figure 9: 2-Axis Tracker [8].

Common leading manufacture of solar tracker in the world is Array Technologies, Inc. from America. In residential category, their product include both single and dual axis tracker such as AZ-125 and AZ-225. Price for each tracker is \$3385 for AZ-125 and \$6250 for AZ-225. The design for both trackers is for low electricity generation, which is 1.8kW and 3kW <sup>[7]</sup>.

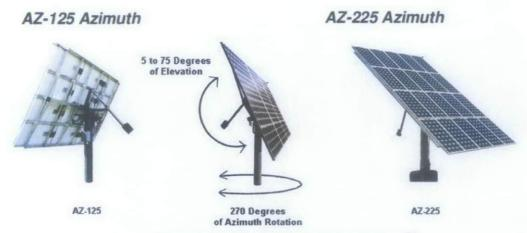


Figure 10: AZ-125 and AZ-225 Tracker [7].

Based on the product data sheets, the movement of the solar collector is using low power motor to minimize power consumption during the system operation. Obviously, as the tracker being used for a remote home, they are using microcontroller to senses the environment by receiving input from a sensor and affects its surroundings by controlling the motor <sup>[7]</sup>.

In considering for the project, the best tracker type to be selected is the twoaxis tracker because it generates more energy compare to one-axis tracker and low power motor should be used to minimize the power consumption. Furthermore, for a remote home, tracking system using a sensor is relevance because it will be easier to set up at a different location.

# CHAPTER 3 METHODOLOGY

#### 3.1 Project Flow

Preliminary steps are carried before the construction of the prototype. The steps are illustrated in the flow chart in the following Figure and the project timeframe is attached on **APPENDIX E**.

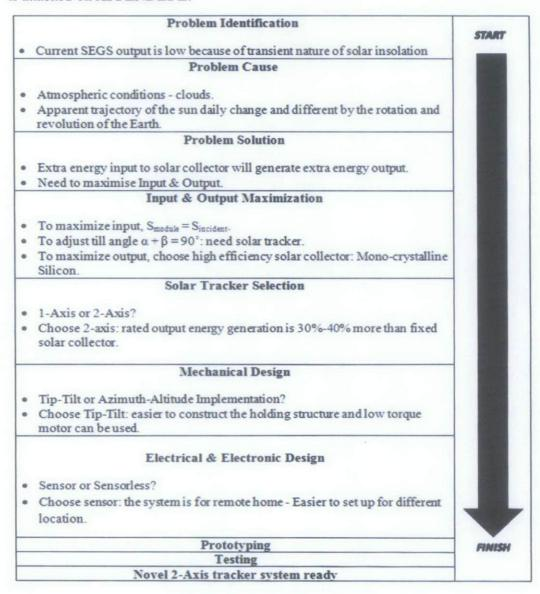


Figure 11: Project Flow Chart.

#### 3.2 Design Approach

The design approach applied in this project is a problem-solving approach. The steps begin with recognizing the main objective that is to design a suitable and cost effective tracker for domestic use. The main objective will be used as a general guideline until the project complete.

Next, scientific prove is used to identify the real problems. As the problems are identified thoroughly, research on available product in the market is done to generate alternative solutions for the target problems. Next, selection for the best alternative solution is conducted. The selection will be gauge by the cost and the time limit. Finally, to evaluate the feasibility of the solution, prototype is tested for the efficiency.

#### 3.3 Mechanical Design

Mechanical part in this project is important in order to construct the best structure for the prototype. Previously, selection is made for two-axis tracking system as it generates more energy compare to one-axis tracker. In implementation of two-axis tracker, there are two kind of design; Tip-Tilt and Azimuth-Altitude [11].

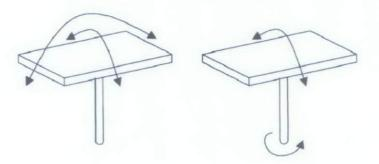


Figure 12: Tip-Tilt [11].

Figure 13: Azimuth-Altitude [11].

The selection of implementation will be considering the size of the motors that are needed to drive the solar collector at two-axis. In two-axis solar tracker, the design will need two different motor to drive the solar collector. As in Figure 12, the Tip-Tilt implementation may need two same size motor because both motor will drive the load of solar collector only.

However, in Figure 13, one motor has to drive the load for solar collector and one motor has to drive the load for the entire structure. If Azimuth-Altitude is selected, a big size of motor is needed as it drives a bigger load. This big motor will be costly and consume more energy.

Tip-Tilt implementation is selected and using the Google Sketch software, the mechanical structure is properly designed. The design is shown in the following figure.

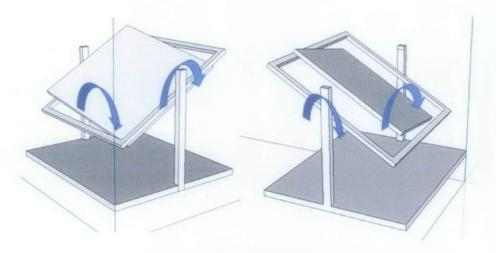


Figure 14: Mechanical Structure.

#### 3.4 Electrical and Electronic Design

In order to align solar collector, electrical and electronic part is important to control the turning direction and position of the motor as it receives input from the sensors.

There are two types of electric motors; AC and DC motor. This project uses DC motor because solar collectors will generate DC voltage. It will be easier to power up and control the DC motor instead of AC motor. In addition, it is recommended to use DC compound motor as it gives good torque and stable speed.

#### 3.4.1 Basic Control for Turning Direction and Position of DC Motor

To control the turning direction of DC motor, we can manually change the supply polarity to the motor. In industry, DC motors turning direction is controlled by using a transistor configuration called as 'H-bridge'.

The 'H-bridge' is useful to control the turning direction but not the speed. To control the turning direction of DC motor, the transistor pair in the circuit needs to be automatically switched 'ON' and 'OFF'. The automation is done using programmed microcontroller.

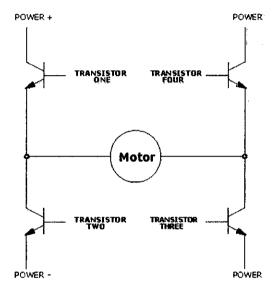


Figure 15: H-Bridge.

Next, for controlling the position of the motor, the system needs a FEEDBACK method. FEEDBACK will determine the present position of the motor. The motor can be adjusted to demand position by referring to present position of the motor.

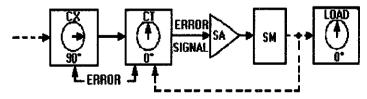


Figure 16: Controlling Motor Position using FEEDBACK Method [9].

Based on what has been review, to control the turning direction and the position of DC motor automatically, the system need:

- H-BRIDGE and Microcontroller to control direction.
- FEEDBACK to control position of DC motor.

#### 3.4.2 Servo System -To Control Turning Direction and Position of DC Motor

A closed-loop control system is another name for a servo system. To be classified as a servo, a control system must be capable of the following:

- Accepting an order that defines the desired result.
- Determining the present conditions by some method of feedback
- Comparing the desired result with the present conditions and obtaining a difference or an error signal.
- Issuing a correcting order (the error signal) that will properly change the existing conditions to the desired result.
- Obeying the correcting order

In a dc position servo system, the amplitude and polarity of a dc error signal respectively are used to determine the amount and direction the load will be driven [9].

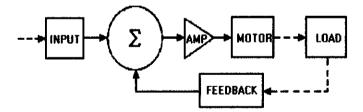


Figure 17: Block Diagram of Position Servo [9].

From Figure 17, sum point '\sum' is where the input signal and the FEEDBACK signal are summed to produce the error signal. The control circuit for servo system includes H-bridge and the FEEDBACK.

#### 3.4.3 Design a Servo System with Input from 555 Timer

To drive a different size of load, the system needs a common circuit that can be used to drive different DC motor size. Different DC motor sizes will need a different supply. Figure 18 is a practical circuit that can operate +5V to +7V DC motor without changing the circuit design.

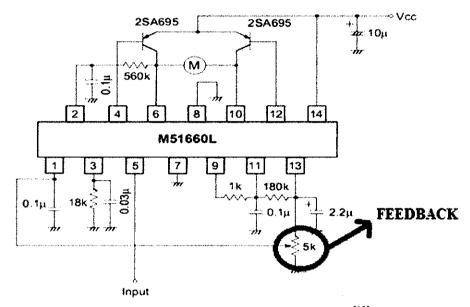


Figure 18: Servo System Control Circuit [10].

Referring to Figure 18, the most important component to design the servo system is M51660L chip (servo motor control for radio-controlled). The datasheet for the chip M51660L is attached on the APPENDIX D.

In order to control the direction of the servo system, the system requires a PWM signal input. A short pulse (1ms-1.4ms) makes the servo drive to one direction and a long pulse (1.6ms-2.0ms) makes it drive to the other direction and at the medium pulse (1.5ms), the system is in a static condition. The working PWM signal for servo system is around 1ms to 2ms.

Today, there are several ways to generate PWM; most of it is using microcontroller. However, in order to minimize the cost and the complexity, the PWM will be generated by using 555 Timer (servo driver).

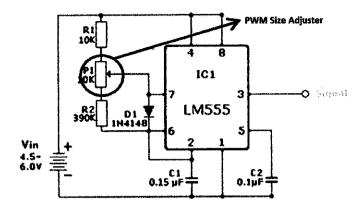


Figure 19: Servo Driver Circuit.

The equations for the 555 Timer are simple and easy to use. They are as follows:

$$T_{HIGH} = 0.693(R_1 + P_1)C$$

$$T_{LOW} = 0.693(R_2)C$$

Since  $P_1$  is variable resistor, it varies from  $\partial\Omega$  to  $1\partial K\Omega$ . At the same time, the signal varies from:

$$T_1 = 0.693(10K + 0)0.15e^{-\delta} = 1.039ms$$

$$T_2 = 0.693(10K + 10K)0.15e^{-6} = 2.079ms$$

To drive the DC motor, output signal from servo driver in Figure 19 is connected to input signal of servo system in Figure 18. For the purpose of explanation, assume 'FEEDBACK' potential resistor is fixed at the middle point. As the 'PWM Size Adjuster' potential resistor varies, the turning direction of the motor will also varies because the servo driver is generating a variable signal size.

Now, let fix the 'PWM Size Adjuster' potential resistor at the middle point. As the 'FEEDBACK' potential resistor varies, the turning direction of the motor will also varies because the servo system is feed backing a variable signal size.

From the two control theory above, there are two options in controlling the turning direction of the DC motor using servo system. First option is to vary the input signal while fixing the FEEDBACK signal and second option is vary the FEEDBACK signal while fixing the input signal.

#### 3.4.4 Servo System with Input from 555 Timer and Sensor (LDRs)

Based on previous theory, to turn the motor, a manual operation is needed to vary the potential resistor value. From the main objective, the system should be operated by receiving input from a sensor (LDRs).

To perform an automatic operation for varying the potential resistor value at 'FEEDBACK' or at 'PWM Size Adjuster', the system needs to parallel the LDRs as in Figure 20 and Figure 21.

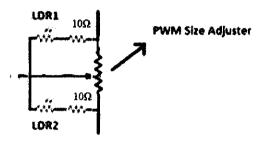


Figure 20: Parallel LDRs to 'PWM Size Adjuster' Potential Resistor.

Refer to Figure 20, the aim is to vary the input signal while fixing the FEEDBACK signal. Here, the both potential resistor is set somewhere in the middle to ensure that the servo motor is static. Next, we parallel LDRs with the 'PWM Size Adjuster' potential resistor. Right now, the input signal will be automatically adjusted by the LDRs.

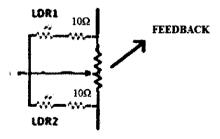


Figure 21: Parallel LDRs to 'FEEDBACK' Potential Resistor.

Refer to Figure 21, the aim is to fix the input signal while vary the FEEDBACK signal. Here, the both potential resistor is set somewhere in the middle to ensure that the servo motor is static. Next, we parallel LDRs with the

'FEEDBACK' potential resistor. Right now, the FEEDBACK signal will be automatically adjusted by the LDRs.

As both potential resistors is set somewhere in the middle, the total resistance depends on the LDRs, where:

$$R_L = \frac{(R_{LDR1} + 10)R_{potentialL}}{R_{LDR1} + 10 + R_{potentialL}}$$

and

$$R_{R} = \frac{(R_{LDR2} + 10)R_{potentialR}}{R_{LDR2} + 10 + R_{potentialR}}$$

Where,

 $\bar{R}_L$  = Left total resistance  $\bar{R}_{LDR2}$  =  $\bar{R}_{ight} L\bar{D}\bar{R}$  resistance

 $R_R$  = Right total resistance  $R_{potentialL}$  = Left potential resistance

 $R_{LDR1}$  = Left LDR Resistance  $R_{potentialR}$  = Right potential resistance

As there are invariance on  $R_L$  and  $R_R$ , there are also invariance on left voltage  $(V_L)$  and right voltage  $(V_R)$ . So, the servo motor turning direction now depends on the LDRs instead of potential resistor. The mechanism of motor turning direction is simplified by the following figure.

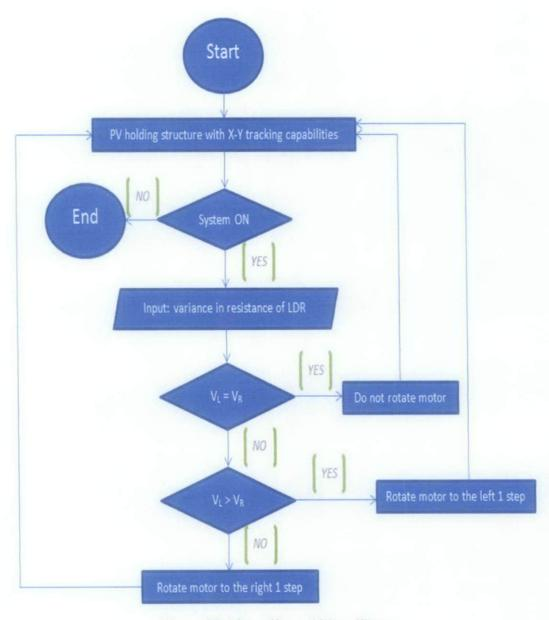


Figure 22: Motor Control Flow Chart.

#### 3.5 Tool/Equipment Requirements

#### 3.5.1 Sensors - Light Dependent Resistor

Light Dependent Resistor (LDR) is very useful, especially in the light / dark sensor circuit. If the light falling on the LDR, photon is absorbed by the semiconductor give outer bound electrons enough energy to jump into the conduction band. Free electrons are generated (and the hole pairs) and LDR start conducting as the light reduce the resistance [11].



Figure 23: Light Dependent Resistor.

#### 3.5.2 Actuator - Servo Motor

Servos is a small DC motor which has gearbox and some control circuitry. Servo motors have three wires: V<sub>cc</sub>, ground, and signal. The power wire is red, and connected to the +5V-+7V of supply. The ground wire is black or brown and connected to a ground. The signal wire is typically yellow, orange or white and connected to PWM (signal) source. Important design for servo is, no external motor drivers required to operate it. A short pulse of signal makes the servo drive to one direction and a long pulse makes it drive to the other direction, and at the medium pulse (around 1.5ms pulse), puts it in static condition.



Figure 24: Servo Motor.

## 3.5.3 Servo Driver - ESKY EK2-0907

ESKY EK2-0907 can connect two sets of servo and control it with good stability and high precision. It is very practical for testing the performance the motor and there is no need to connect transmitter and receiver, which is equal to the function of "manually operation receiver", can imitate receiver operating the servo by turning the knob.



Figure 25: Servo Driver.

# 3.6 Software Requirements

## 3.6.1 Microsoft Excel

Microsoft Excel is user friendly software that very useful for complex equation calculation. This is useful for simulation study of solar geometry.

# 3.6.2 Google SketchUp

Google SketchUp is a free and easy to learn which allowing anyone to model in 3D quickly and accurately. This is useful for 3D structure design for the tracker.

# 3.7 Prototyping

Before the construction of the prototype executed, the design should be considering the size of solar collector that relevance for domestic application. 10Watts (SPM010-M) solar collector with dimensions 40cm x 30cm x 3cm from SC Origin (M) Sdn. Bhd. is suitable for the prototype [12]. By referring on the dimensions, the prototype will be designed and constructed for 10Watts solar tracker.

During the buying process of the equipment, survey on the market is made to select affordable and reasonable price. Cost for the prototype is shown in following table.

Table 1: Cost Breakdown.

No.	Tool/Equipment	Price (RM)
1	2 DF15SR 360 Degree Rotation servo (15kg)	140.00
2	1 E-Sky Servo Driver - EK2-090	60.00
3	4 LDRs	5.00
4	6 Volts Battery	10.00
5	Structure Steel with Nut and Bolt	50.00
	Total	RM 265.00

The cost for this project is RM 265.00. However, the solar collector is replaced by polystyrene as the dummy because the price is very expensive.

After all required equipment is gathered, the construction of prototype is executed. The prototype design is for two-axis tracker that has two degree of freedom which acts as the axis of spin. The axis is normal to each other based on Tip-Tilt implementation. To drive the 2-Axis Tilt, each axis will be rotate using a different servo motor and for controlling the rotation of each axis, two LDRs will be used as the sensor.

The prototype and the circuit diagram are in the following figure.




Figure 26: Prototype.

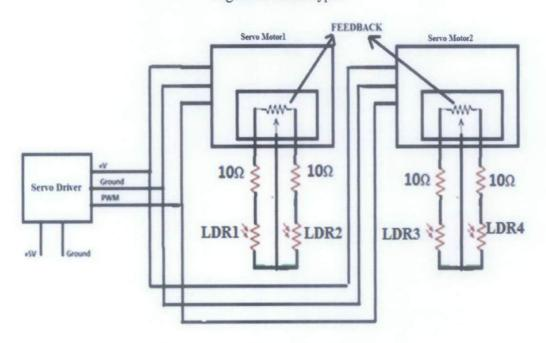


Figure 27: Prototype Circuit Diagram.

From Figure 27, the prototype is controlled by fixing the input signal while varying the FEEDBACK signal. The recommended idea is to use different servo driver for each motor to reduce the complexity and it will be easier to repair if one system broken-down. Yet, as the E-Sky Servo Driver is very costly, the design joins both servo motor to the same servo driver.

After the construction of the prototype finished, it was tested under the real condition. The prototype use light tracking method. Theoretically, it should align the solar collector toward high intensity light source. The test done by using torch light, as the light move to one position, the system constantly follows the light source.

The tracking result was very efficient. The Elevation servo and the Azimuth servo manage to move the solar collector toward the sunlight effectively. However, adjustment can be made at the sensor (LDRs) to increase the precision of solar collector alignment.

The prototype had achieved project objective as solar tracking system. Furthermore, the project successful eliminates the need of microcontroller to control the servo motor. The best way to define the benefit of this system is to compare it with current tracking system. The comparison is between the common tracker (using microcontroller) and the project tracker (not using microcontroller). Full comparison is in the following table.

Table 2: Tracker Comparison.

Comparison	Common tracker	Designed tracker
	Need microcontroller to control system.	System directly controlled by LDRs.
Complexity	One microcontroller is used to control all the motor.  Use complex algorithm.	Each motor is controlled using separate servo driver.  control system is different for each motor
	<ul><li>1 option in controlling the turning</li><li>direction of the motor.</li><li>Vary the input signal while fixing</li></ul>	2 options in controlling the turning direction of the DC motor using servo
	the FEEDBACK signal.	system.

		<ul> <li>Vary the input signal while fixing the FEEDBACK signal.</li> <li>Vary the FEEDBACK signal while fixing the input signal.</li> <li>Depends on the sensor</li> </ul>
	Depends on the sensor type.  Optimise sensor for better accuracy.	type.  Optimise sensor for better accuracy.
Efficiency	<ul> <li>To microcontroller, analog input from sensor is chunky.</li> <li>To reads voltage between 0 to 5 volts with resolution of 10-bit (1024 values).</li> <li>5/1024 = 4.8 mV is the smallest voltage change it can measure.</li> <li>Control system not triggered as if voltage change below 4.8mV.</li> </ul>	System triggered as if there are different voltage between LDRs pair.
Maintenance Requirement	Entire system affected, if control system broke down.	Each motor is controlled using separate servo driver.  • 2 control system in 1 tracker.  • If 1 control system broke down, 1 control system still can operate.
Cost	Control system consists of Microcontroller and electronic components - Expensive.	Control system consists of electronics components - Cheap.

# CHAPTER 4 RESULT AND DISCUSSION

# 4.1 Analysis on Earth-Sun Geometry at UTP for Year 2011

Solar geometry simulation was done by using Microsoft Excel. The data input is UTP location and this simulation is just for year 2011. The equation for the simulation is from solar geometry Literature review in CHAPTER 2.

The latitude for UTP is +4.386 and the longitude is +100.979. The time zone for Malaysia is UTC+8 hours. By using this input data, calculation can be made for Elevation angle, Azimuth angle, sunlight duration, earth declination, sunrise and sunset.

# 4.1.1 Solar Insolation at Universiti Teknologi Petronas

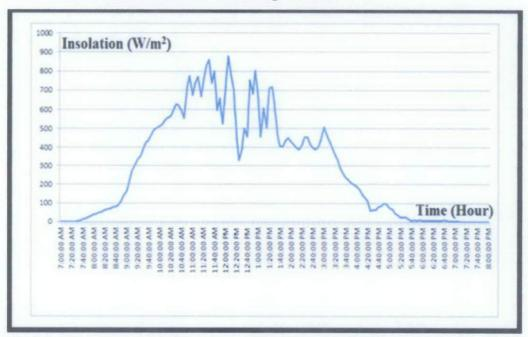


Figure 28: Solar Insolation vs. Time.

The insolation data was collected on 5<sup>th</sup> January 2011 at block P in UTP using CMP 11 pyranometer. The full result of analysis is on **APPENDIX A.** The total insolation for 5<sup>th</sup> January 2011 is 45597.97W/m<sup>2</sup>. Referring to Figure 28, the quantity of solar insolation reaching UTP surface in a day is known to be influenced by the sunlight duration of the day. However, atmospheric conditions as cloud cause a variation in the quantity of solar radiation.

Atmospheric conditions create a big problem in power generation for SEGS but this problem cannot be eliminated because it is a nature form. However, by using solar tracker, this problem can be minimised to produce extra energy generation.

Referring to the solar tracker review in CHAPTER 1, 30% - 40% energy could be produce for a single day. Theoretically, if the pyranometer is attached to 2-axis solar tracker, 37% more solar insolation will be collected. High solar insolation will maximize the SEGS energy generation throughout the day.

# 4.1.2 Solar Calculations for 1 Day at Universiti Teknologi Petronas

Here, solar calculation is for 5<sup>th</sup> January 2011. The full result of analysis is on APPENDIX B.

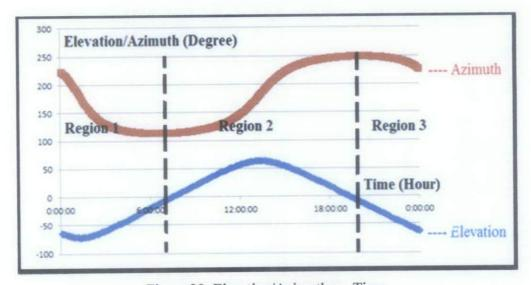


Figure 29: Elevation/Azimuth vs. Time.

Referring to the Figure 29, there are three different regions that have to be known. Region 1 and Region 3 is the time where UTP experience night. On the other hand, Region 2 is the time where UTP experience day. Day or night is determined by the polarity of Elevation angle. If Elevation angle is positive, UTP experience day because UTP receive sunlight but if it negative UTP experience night.

From the graph, as the Elevation angle varies throughout the day, Azimuth angle also varies. In considering the day time for UTP in Region 2, the sun seem moving from East to West. Further analysis show that the speed of sun movement is about 1° shifting for every four minutes.

Relating to the project, the Elevation and Azimuth angle need to be tracked by the two-axis tracker instead of one-axis tracker because there two different angle that change as the time shift. Furthermore, the tracking system does not need a very fast motor because the sun moves very slowly.

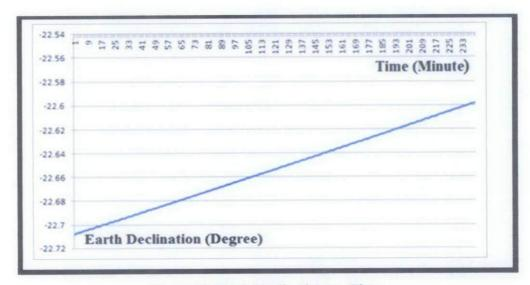


Figure 30: Earth Declination vs. Time.

Referring to the Figure 30, earth declination varies from -15.7° to -16.0°; the value of variation is less than 1° which is too small for the entire day. Further analysis shows that, the path of sun movement will almost be the same for a week.

# 4.1.3 Solar Calculations for 1 Year at Universiti Teknologi Petronas

Here, solar calculation is for year 2011. The full result of analysis is on APPENDIX C.

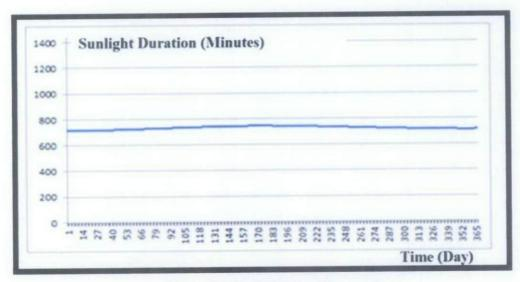


Figure 31: Sunlight Duration vs. Time.

Referring to the Figure 31, it shows that UTP receive sunlight approximately about 700 to 750 minutes for a single day. The sunlight period is relatively high which make this location suit for installation of SEGS.

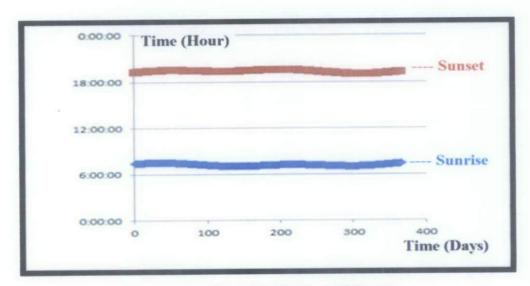


Figure 32: Sunrise and Sunset.

Referring to the Figure 32, for the entire year the sunrise is approximately at  $\bar{7}$  a.m and the sunset is approximately at 7 p.m. from this result, the of solar tracker should be turn 'ON' slightly before the sunrise to ensure it ready to track the sun. Next, the tracker must be turned 'OFF' after 7 p.m as there is no sunlight for energy generation and operating the tracker during night is a energy waste because motor consume energy.

## 4.2 Achievements

- a. There are two options in controlling the turning direction of the DC motor using servo system:
  - Vary the input signal while fixing the FEEDBACK signal.
  - Vary the FEEDBACK signal while fixing the input signal.
- b. The project successful eliminates the need of microcontroller to control the servo motor.
- c. The project uses the light tracking method to align the solar collector toward the sunlight by using four LDRs as the sensor of the light source.
- d. The Elevation servo and the Azimuth servo manage to move the solar collector toward the sunlight effectively.
- e. There is one way to optimize the alignment of solar collector toward the sunlight:
  - Optimize the sensor (LDRs).
- f. The prototype has achieved project objective as solar tracking system.

# CHAPTER 5 CONCLUSION AND RECOMMENDATION

#### 5.1 Conclusion

Solar geometry is the factors that determine the potential penetration of solar energy throughout the day. The knowledge gain produces many methods and solutions in designing the solar tracking system. Among the available methods, best alternative had been chosen to be the final design.

Finally, this project presents a simple and effective way in controlling a sun tracking system without microprocessor system. The prototype demonstrates a working solution to maximize the output of SEGS with perfect position for solar collector at the point of maximum light intensity. All the objectives are achieved.

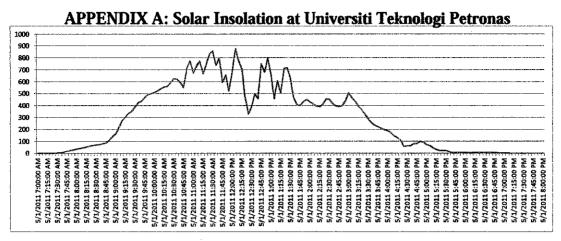
## 5.2 Recommendation

Based on the project, small servo motor was used with low torque capability. So, in larger scale utilization, there is a need to use larger motor to drive a bigger torque. However, selection of motor should be considering the operation cost in term of power consumption, there should be high energy generation compared to its consumption to define a good SEGS.

One of the best ways instead of using bigger motor is using gearing system. The advantage of gear system is to improve the ability of small motor to drive a big load. Furthermore, gearing system will not affect the efficiency of the tracker theoretically because this gear will decrease the motor speed which is not too important as sun move slowly

# REFERENCES

- Economic Plan Unit. (2001). Eight Malaysian Plan, 2001-2005 (Ch. 3). Economic Plan Unit, Malaysia: Author.
- Christiana Honsberg & Stuart Bowden. (2010). Photovoltaic Education. Retrieve from http://www.pveducation.org/ on 03 Sept 2010.
- Michael Pidwirny. (2010). Earth-Sun Geometry. Retrieve from <a href="http://www.physicalgeography.net/fundamentals/6h.html">http://www.physicalgeography.net/fundamentals/6h.html</a> on 03 Sept 2010.
- Sunnywin Energy C.C. (2010). Functional Principle of a Solar Cell. Retrieve from <a href="http://www.Sunnywinenergy.com/en/AboutSun\_02\_en.htm">http://www.Sunnywinenergy.com/en/AboutSun\_02\_en.htm</a> on 10 Sept 2010.
- Katrine Flarup Jensen. (2008). Performance Comparison of a Dye-Sensitized and a Silicon Solar Cell under Idealized and Outdoor Conditions (Master's thesis, Technical University of Denmark, Denmark). Retrieve from <a href="http://orbit.dtu.dk/getResource?recordId=242554&objectId=1&versionId=1">http://orbit.dtu.dk/getResource?recordId=242554&objectId=1&versionId=1</a> on 15 Sept 2010.
- Libra Energy Org. (2010). Solar Trackers. Retrieve from <a href="http://www.libra-energy.eu/products/solar-trackers-en">http://www.libra-energy.eu/products/solar-trackers-en</a> on 18 Sept 2010.
- Array Technologies, Inc. (2010). WattSun Solar Tracker Retail Price Sheet. Retrieve from <a href="http://www.wattSun.com/prices/WattSun\_Tracker\_Prices.pdf">http://www.wattSun.com/prices/WattSun\_Tracker\_Prices.pdf</a> on 18 Sept 2010.
- Premier Power Renewable Energy, Inc. (2010). Premier Power. Retrieve from <a href="http://www.premierpower.com">http://www.premierpower.com</a> on 18 Sept 2010.
- [9] ETCS Richard J. Bliss. (1998). Module 15: Principles of Synchros, Servos, and Gyros. [Lecture notes]. US Navy, United State: Naval Education and Training Professional Development and Technology Center.
- [10] Mitsubishi Electric Corporation. (2011). Servo Motor Control For Radio Control. Retrieve from <a href="http://www.hewittonline.net/m51660l.pdf">http://www.hewittonline.net/m51660l.pdf</a> on 15 Feb 2011.
- Mohamad Fazman Bin Mohamad Yunus. (2010). Design And Development Of Solar Tracking (Undergraduate's thesis, Universiti Teknologi Malaysia). Retrieve from <a href="http://psm.fke.utm.my/libraryfke/files/695\_MOHAMADFAZMANBINMOHAMADYUNUS2010.pdf">http://psm.fke.utm.my/libraryfke/files/695\_MOHAMADFAZMANBINMOHAMADYUNUS2010.pdf</a> on 15 Feb 2011.
- SC Origin (M) Sdn. Bhd. (2011). Solar Panel –Mono-crystalline (SPM010-M) with 10 Wp. Retrieve from <a href="http://scorigin.com/yahoo\_site\_admin/assets/docs/Solar\_Panel\_10\_Watts\_SPM010-M.7262257.pdf">http://scorigin.com/yahoo\_site\_admin/assets/docs/Solar\_Panel\_10\_Watts\_SPM010-M.7262257.pdf</a> on 15 Feb 2011.



5/1/2011 7:00:00 AM	
5/1/2011 7:05:00 AM	0.2
5/L/2011 7:10:00 AM	0
5/1/2011 7:15:00 AM	0
5/1/2011 7:20:00 AM	0
5/1/2011 7:25:00 AM	0.36
5/1/2011 7:30:00 AM	1.64
5/1/2011 7:35;00 AM	4,64
5/1/2011 7:40:00 AM	. 11.37
5/1/2011 7:45:00 AM	17.56
5/1/2011 7:50:00 AM	24.09
5/1/2011 7:55:00 AM	30,39
5/1/2011 8:00:00 AM	36.76
5/1/2011 8:05:00 AM	41.82
5/1/2011 8:10:00 AM	47.88
5/1/2011 8:15:00 AM	53.33
5/1/2011 8:20:00 AM	62.33
5/1/2011 8:25:00 AM	67.19
5/1/2011 8:30:00 AM	70.48
5/1/2011 8:35:00 AM	75.68
5/1/2011 8;40:00 AM	81,71
5/1/2011 8:45:00 AM	88.15
5/1/2011 8:50:00 AM	107.8
5/1/2011 8:55:00 AM	141,41
5/1/2011 9:00:00 AM	164,01
5/1/2011 9:05:00 AM	213,66
5/1/2011 9:10:00 AM	272.73
5/1/2011 9:15:00 AM	303.46
5/1/2011 9:20:00 AM	334.66
5/1/2011 9:25:00 AM	352.66
5/1/2011 9:30:00 AM	388.46
5/1/2011 9:35:00 AM	425.1
5/1/2011 9:40:00 AM	437,57
5/1/2011 9:45:00 AM	468.19
5/1/2011 9:50:00 AM	492,34
5/1/2011 9:55:00 AM	502.18
5/I/2011 10:00:00 AM	511.04
5/1/2011 10:05:00 AM	522.57
5/1/2011 10:10:00 AM	542.72
5/1/2011 10:15:00 AM	555.39
5/1/2011 10:20:00 AM	562.39
5/1/2011 10:25:00 AM	594.66
5/1/2011 10:36:00 AM 5/1/2011 10:35:00 AM	626.16
5/1/2011 10:55:00 AM 5/1/2011 10:40:00 AM	621.79 592.91
5/1/2011 10:45:00 AM	592.91
5/1/2011 10:50:00 AM	718.18
5/1/2011 10:55:00 AM	716.16
5/1/2011 11:00:00 AM	673.54
5/1/2011 11:05:00 AM	735.81 735.81
5/1/2011 11:10:00 AM	733.81
5/1/2011 11:15:00 AM	668.52
5/1/2011 11:20:00 AM	744.9
5/1/2011 11:25:00 AM	832.06
5/1/2011 11:30:00 AM	858.33
5/1/2011 11:35:00 AM	738,78
5/1/2011 11:40:00 AM	797.3
P. 1. POLY 1.1, 10, 10 1.2.1	171.3

5/1/2011 11:45:00 AM	596.25
5/1/2011 11:50:00 AM	656.84
5/1/2011 11:55:00 AM	523.31
5/1/2011 12:00:00 PM	686,4
5/1/2011 12:05:00 PM	876.38
5/1/2011 12:10:00 PM	778.26
5/1/2011 12;15:00 PM	705.6
5/1/2011 12:20:00 PM	475.95
5/1/2011 12:25:00 PM	328.49
5/1/2011 12:30:00 PM	394.02
5/1/2011 12:35:00 PM	499.25
5/1/2011 12:40:00 PM	459.09
5/1/201) 12:45:00 PM	750.91
5/1/2011 12:50:00 PM	681.24
5/1/2011 12:55:00 PM	801.04
5/1/2011 1:00:00 PM	657,09
5/1/2011 1:05:00 PM	458.28
5/1/2011 1:10:00 PM	608.06
5/I/2011 1:15:00 PM	505.19
5/1/2011 1:20:00 PM	711.34
5/1/2011 1:25:00 PM	717.28
5/1/2011 1:30:00 PM	623.44
5/1/2011 1:35:00 PM	467.76
5/1/2011 1:40:00 PM	307.31
5/1/2011 1:45:00 PM	402.59
5/1/2011 1:50:00 PM	433.63
5/1/2011 1:55:00 PM	451.53
5/1/2011 2:00:00 PM	432.8
5/1/2011 2:05:00 PM	413.8
5/L/2011 2:10:00 PM	396.9
5/1/2011 2:15:00 PM	391.11
5/1/2011 2:20:00 PM	413.28
5/L/2011 2:25:00 PM	452.92 453.22
5/1/2011 2:30:00 PM	433,221
5/1/2011 2:35:00 PM	
5/1/2011 2:40:00 PM	396.72
5/1/2011 2:45:00 PM	390.41 402.93
5/1/2011 2:50:00 PM	439.91
15/1/2011 2-55-W PM	
5/1/2011 2:55:00 PM	
5/1/2011 3:00:00 PM	507.17
5/1/2011 3:00:00 PM 5/1/2011 3:05:00 PM	507.17 465.46
5/1/2011 3:00:00 PM 5/1/2011 3:05:00 PM 5/1/2011 3:10:00 PM	507.17 465.46 435.07
5/1/2011 3:00:00 PM 5/1/2011 3:05:00 PM 5/1/2011 3:10:00 PM 5/1/2011 3:15:00 PM	507.17 465.46 435.07 395.73
5/1/2011 3:00:00 PM 5/1/2011 3:05:00 PM 5/1/2011 3:10:00 PM 5/1/2011 3:15:00 PM 5/1/2011 3:20:00 PM	507.17 465.46 435.07
5/1/2011 3:00:00 PM 5/1/2011 3:05:00 PM 5/1/2011 3:10:00 PM 5/1/2011 3:15:00 PM 5/1/2011 3:20:00 PM 5/1/2011 3:25:00 PM	507.17 465.46 435.07 395.73 364.73
5/1/2011 3:00:00 PM 5/1/2011 3:05:00 PM 5/1/2011 3:10:00 PM 5/1/2011 3:15:00 PM 5/1/2011 3:20:00 PM 5/1/2011 3:25:00 PM 5/1/2011 3:30:00 PM	507.17 465.46 435.07 395.73 364.73 328.2
5/1/2011 3:00:00 PM 5/1/2011 3:05:00 PM 5/1/2011 3:10:00 PM 5/1/2011 3:15:00 PM 5/1/2011 3:25:00 PM 5/1/2011 3:25:00 PM 5/1/2011 3:30:00 PM 5/1/2011 3:35:00 PM	507.17 465.46 435.07 396.73 364.73 328.2 291.37
5/1/2011 3:00:00 PM 5/1/2011 3:05:00 PM 5/1/2011 3:10:00 PM 5/1/2011 3:15:00 PM 5/1/2011 3:20:00 PM 5/1/2011 3:25:00 PM 5/1/2011 3:35:00 PM 5/1/2011 3:35:00 PM 5/1/2011 3:35:00 PM	507.17 465.46 435.07 395.73 364.73 328.2 291.37 258.82
5/1/2011 3:00:00 PM 5/1/2011 3:05:00 PM 5/1/2011 3:10:00 PM 5/1/2011 3:15:00 PM 5/1/2011 3:20:00 PM 5/1/2011 3:20:00 PM 5/1/2011 3:30:00 PM 5/1/2011 3:35:00 PM 5/1/2011 3:35:00 PM 5/1/2011 3:35:00 PM 5/1/2011 3:40:00 PM	507.17 465.46 435.07 395.73 364.73 328.2 291.37 258.82 237.32
5/1/2011 3:00:00 PM 5/1/2011 3:05:00 PM 5/1/2011 3:10:00 PM 5/1/2011 3:15:00 PM 5/1/2011 3:20:00 PM 5/1/2011 3:20:00 PM 5/1/2011 3:25:00 PM 5/1/2011 3:35:00 PM 5/1/2011 3:35:00 PM 5/1/2011 3:35:00 PM 5/1/2011 3:45:00 PM	507.17 465.46 435.07 395.73 364.73 328.2 291.37 256.82 237.32 224.22
5/1/2011 3:00:00 PM 5/1/2011 3:05:00 PM 5/1/2011 3:10:00 PM 5/1/2011 3:10:00 PM 5/1/2011 3:25:00 PM 5/1/2011 3:25:00 PM 5/1/2011 3:30:00 PM 5/1/2011 3:30:00 PM 5/1/2011 3:40:00 PM 5/1/2011 3:40:00 PM 5/1/2011 3:40:00 PM 5/1/2011 3:55:00 PM	507.17 465.46 435.07 395.73 364.73 328.2 291.37 2558.82 237.32 224.22 209.68
5/1/2011 3:00:00 PM 5/1/2011 3:05:00 PM 5/1/2011 3:10:00 PM 5/1/2011 3:10:00 PM 5/1/2011 3:25:00 PM 5/1/2011 3:25:00 PM 5/1/2011 3:25:00 PM 5/1/2011 3:30:00 PM 5/1/2011 3:40:00 PM 5/1/2011 3:40:00 PM 5/1/2011 3:40:00 PM 5/1/2011 3:55:00 PM 5/1/2011 3:55:00 PM 5/1/2011 3:55:00 PM	507.17 465.46 435.07 395.73 364.73 328.2 291.37 255.82 237.32 224.22 209.68 199.3
5/1/2011 3:00:00 PM 5/1/2011 3:05:00 PM 5/1/2011 3:10:00 PM 5/1/2011 3:10:00 PM 5/1/2011 3:25:00 PM 5/1/2011 3:25:00 PM 5/1/2011 3:30:00 PM 5/1/2011 3:30:00 PM 5/1/2011 3:40:00 PM 5/1/2011 3:40:00 PM 5/1/2011 3:40:00 PM 5/1/2011 3:55:00 PM	507.17 465.46 435.07 395.73 364.73 328.2 291.37 258.82 237.32 224.22 209.68 199.3 191.24 172.04
5/1/2011 3:00:00 PM 5/1/2011 3:05:00 PM 5/1/2011 3:10:00 PM 5/1/2011 3:15:00 PM 5/1/2011 3:25:00 PM 5/1/2011 3:25:00 PM 5/1/2011 3:35:00 PM 5/1/2011 3:35:00 PM 5/1/2011 3:45:00 PM 5/1/2011 3:45:00 PM 5/1/2011 3:55:00 PM	507.17 465.46 435.07 395.73 364.73 328.22 291.37 258.82 237.32 24.22 209.68 199.3 191.24 172.04 145.1
5/1/2011 3:00:00 PM 5/1/2011 3:05:00 PM 5/1/2011 3:10:00 PM 5/1/2011 3:15:00 PM 5/1/2011 3:25:00 PM 5/1/2011 3:25:00 PM 5/1/2011 3:25:00 PM 5/1/2011 3:35:00 PM 5/1/2011 3:35:00 PM 5/1/2011 3:45:00 PM 5/1/2011 3:50:00 PM 5/1/2011 3:55:00 PM 5/1/2011 3:55:00 PM 5/1/2011 3:55:00 PM 5/1/2011 3:50:00 PM 5/1/2011 3:50:00 PM 5/1/2011 3:50:00 PM 5/1/2011 3:00:00 PM 5/1/2011 3:00:00 PM	507.17 465.46 435.07 336.73 364.73 328.2 291.37 255.82 227.32 224.22 209.68 199.3 191.24 172.04 145.1 131.91
5/1/2011 3:00:00 PM 5/1/2011 3:05:00 PM 5/1/2011 3:10:00 PM 5/1/2011 3:15:00 PM 5/1/2011 3:25:00 PM 5/1/2011 3:25:00 PM 5/1/2011 3:35:00 PM 5/1/2011 3:35:00 PM 5/1/2011 3:40:00 PM 5/1/2011 3:45:00 PM 5/1/2011 3:55:00 PM 5/1/2011 3:55:00 PM 5/1/2011 3:05:00 PM 5/1/2011 3:05:00 PM 5/1/2011 3:05:00 PM 5/1/2011 3:05:00 PM 5/1/2011 4:05:00 PM 5/1/2011 4:05:00 PM	507.17 465.46 435.07 336.73 364.73 228.2 291.37 258.82 237.32 224.22 209.68 199.3 191.24 172.04 145.1 131.91 108.09
5/1/2011 3:00:00 PM 5/1/2011 3:05:00 PM 5/1/2011 3:10:00 PM 5/1/2011 3:15:00 PM 5/1/2011 3:25:00 PM 5/1/2011 3:25:00 PM 5/1/2011 3:35:00 PM 5/1/2011 3:35:00 PM 5/1/2011 3:40:00 PM 5/1/2011 3:45:00 PM 5/1/2011 3:55:00 PM 5/1/2011 3:55:00 PM 5/1/2011 3:55:00 PM 5/1/2011 4:00:00 PM 5/1/2011 4:00:00 PM 5/1/2011 4:00:00 PM 5/1/2011 4:00:00 PM 5/1/2011 4:25:00 PM	507.17 465.46 435.07 395.73 364.73 228.2 291.37 258.82 277.32 224.22 209.68 199.3 191.24 172.04 145.1 131.91 108.09 552.29
5/1/2011 3:00:00 PM 5/1/2011 3:05:00 PM 5/1/2011 3:10:00 PM 5/1/2011 3:15:00 PM 5/1/2011 3:25:00 PM 5/1/2011 3:25:00 PM 5/1/2011 3:35:00 PM 5/1/2011 3:35:00 PM 5/1/2011 3:45:00 PM 5/1/2011 3:45:00 PM 5/1/2011 3:55:00 PM 5/1/2011 3:55:00 PM 5/1/2011 3:55:00 PM 5/1/2011 3:55:00 PM 5/1/2011 4:00:00 PM 5/1/2011 4:35:00 PM	507.17 465.46 435.07 395.73 364.73 328.2 291.37 259.82 237.32 224.22 209.68 199.3 191.24 172.04 445.1 131.91 108.09 59.29 61.45
5/1/2011 3:00:00 PM 5/1/2011 3:05:00 PM 5/1/2011 3:10:00 PM 5/1/2011 3:15:00 PM 5/1/2011 3:25:00 PM 5/1/2011 3:25:00 PM 5/1/2011 3:25:00 PM 5/1/2011 3:35:00 PM 5/1/2011 3:35:00 PM 5/1/2011 3:35:00 PM 5/1/2011 3:55:00 PM 5/1/2011 4:05:00 PM 5/1/2011 4:05:00 PM 5/1/2011 4:05:00 PM 5/1/2011 4:25:00 PM 5/1/2011 4:25:00 PM 5/1/2011 4:35:00 PM 5/1/2011 4:35:00 PM	507.17 465.46 435.07 395.73 395.73 364.73 328.22 291.37 258.82 237.32 242.22 209.68 199.3 191.24 172.04 445.1 131.91 108.09 59.29 61.45 64.4
5/1/2011 3:00:00 PM 5/1/2011 3:05:00 PM 5/1/2011 3:10:00 PM 5/1/2011 3:10:00 PM 5/1/2011 3:20:00 PM 5/1/2011 3:20:00 PM 5/1/2011 3:25:00 PM 5/1/2011 3:30:00 PM 5/1/2011 3:40:00 PM 5/1/2011 3:40:00 PM 5/1/2011 3:40:00 PM 5/1/2011 3:50:00 PM 5/1/2011 3:50:00 PM 5/1/2011 4:50:00 PM 5/1/2011 4:00:00 PM 5/1/2011 4:00:00 PM 5/1/2011 4:15:00 PM 5/1/2011 4:30:00 PM	507.17 465.46 435.07 336.73 364.73 328.2 291.37 255.82 227.32 224.22 209.68 199.3 191.24 172.04 145.1 131.91 108.09 59.29 61.45 64.45 80.34
5/1/2011 3:00:00 PM 5/1/2011 3:10:00 PM 5/1/2011 3:10:00 PM 5/1/2011 3:10:00 PM 5/1/2011 3:20:00 PM 5/1/2011 3:20:00 PM 5/1/2011 3:25:00 PM 5/1/2011 3:30:00 PM 5/1/2011 3:40:00 PM 5/1/2011 3:40:00 PM 5/1/2011 3:40:00 PM 5/1/2011 3:50:00 PM 5/1/2011 3:50:00 PM 5/1/2011 4:00:00 PM 5/1/2011 4:00:00 PM 5/1/2011 4:00:00 PM 5/1/2011 4:15:00 PM 5/1/2011 4:20:00 PM 5/1/2011 4:30:00 PM 5/1/2011 4:30:00 PM 5/1/2011 4:40:00 PM 5/1/2011 4:40:00 PM	507.17
5/1/2011 3:00:00 PM 5/1/2011 3:05:00 PM 5/1/2011 3:10:00 PM 5/1/2011 3:15:00 PM 5/1/2011 3:25:00 PM 5/1/2011 3:25:00 PM 5/1/2011 3:35:00 PM 5/1/2011 3:35:00 PM 5/1/2011 3:40:00 PM 5/1/2011 3:55:00 PM 5/1/2011 3:55:00 PM 5/1/2011 3:55:00 PM 5/1/2011 3:55:00 PM 5/1/2011 4:00:00 PM 5/1/2011 4:00:00 PM 5/1/2011 4:00:00 PM 5/1/2011 4:20:00 PM 5/1/2011 4:20:00 PM 5/1/2011 4:20:00 PM 5/1/2011 4:20:00 PM 5/1/2011 4:30:00 PM 5/1/2011 4:30:00 PM 5/1/2011 4:30:00 PM 5/1/2011 4:40:00 PM 5/1/2011 4:55:00 PM	507.17 465.46 435.07 395.73 395.73 364.73 291.37 291.37 2258.82 297.32 224.22 209.68 199.3 191.24 172.04 145.1 131.91 108.09 59.29 61.45 64.4 80.34 80.34
5/1/2011 3:00:00 PM 5/1/2011 3:00:00 PM 5/1/2011 3:10:00 PM 5/1/2011 3:10:00 PM 5/1/2011 3:25:00 PM 5/1/2011 3:25:00 PM 5/1/2011 3:35:00 PM 5/1/2011 3:35:00 PM 5/1/2011 3:40:00 PM 5/1/2011 3:45:00 PM 5/1/2011 3:55:00 PM 5/1/2011 3:55:00 PM 5/1/2011 3:55:00 PM 5/1/2011 3:55:00 PM 5/1/2011 4:00:00 PM 5/1/2011 4:00:00 PM 5/1/2011 4:00:00 PM 5/1/2011 4:00:00 PM 5/1/2011 4:25:00 PM 5/1/2011 4:25:00 PM 5/1/2011 4:25:00 PM 5/1/2011 4:25:00 PM 5/1/2011 4:30:00 PM 5/1/2011 4:30:00 PM 5/1/2011 4:30:00 PM 5/1/2011 4:30:00 PM 5/1/2011 4:55:00 PM	507.17 465.46 435.07 395.73 364.73 328.2 291.37 258.82 291.37 224.22 209.68 199.3 199.3 199.3 199.34 172.04 445.1 131.91 108.09 59.29 61.45 64.4 80.34 80.34 82.43 99.52
5/1/2011 3:00:00 PM 5/1/2011 3:00:00 PM 5/1/2011 3:10:00 PM 5/1/2011 3:10:00 PM 5/1/2011 3:20:00 PM 5/1/2011 3:20:00 PM 5/1/2011 3:20:00 PM 5/1/2011 3:30:00 PM 5/1/2011 3:30:00 PM 5/1/2011 3:40:00 PM 5/1/2011 3:40:00 PM 5/1/2011 3:50:00 PM 5/1/2011 3:50:00 PM 5/1/2011 4:00:00 PM 5/1/2011 4:00:00 PM 5/1/2011 4:10:00 PM 5/1/2011 4:10:00 PM 5/1/2011 4:20:00 PM 5/1/2011 4:20:00 PM 5/1/2011 4:20:00 PM 5/1/2011 4:20:00 PM 5/1/2011 4:35:00 PM 5/1/2011 4:35:00 PM 5/1/2011 4:35:00 PM 5/1/2011 4:35:00 PM 5/1/2011 4:50:00 PM	507.17 465.46 435.07 395.73 364.73 328.2 291.37 259.82 237.32 224.22 209.68 199.3 191.24 172.04 445.1 131.91 108.09 59.29 61.45 64.4 80.34 82.43 99.55 95.58
5/1/2011 3:00:00 PM 5/1/2011 3:10:00 PM 5/1/2011 3:10:00 PM 5/1/2011 3:20:00 PM 5/1/2011 3:20:00 PM 5/1/2011 3:25:00 PM 5/1/2011 3:25:00 PM 5/1/2011 3:30:00 PM 5/1/2011 3:40:00 PM 5/1/2011 3:40:00 PM 5/1/2011 3:40:00 PM 5/1/2011 3:50:00 PM 5/1/2011 3:50:00 PM 5/1/2011 4:00:00 PM 5/1/2011 4:00:00 PM 5/1/2011 4:15:00 PM 5/1/2011 4:15:00 PM 5/1/2011 4:20:00 PM 5/1/2011 4:20:00 PM 5/1/2011 4:20:00 PM 5/1/2011 4:30:00 PM 5/1/2011 4:30:00 PM 5/1/2011 4:30:00 PM 5/1/2011 4:30:00 PM 5/1/2011 4:50:00 PM 5/1/2011 4:50:00 PM 5/1/2011 5:00:00 PM 5/1/2011 5:00:00 PM	507.17 465.46 435.07 395.73 395.73 364.73 228.2 291.37 258.82 237.32 224.22 209.68 199.3 191.24 172.04 445.1 131.91 108.09 59.29 64.45 64.4 80.34 80.34 82.43 99.52 99.59
5/1/2011 3:00:00 PM 5/1/2011 3:00:00 PM 5/1/2011 3:10:00 PM 5/1/2011 3:20:00 PM 5/1/2011 3:20:00 PM 5/1/2011 3:25:00 PM 5/1/2011 3:30:00 PM 5/1/2011 3:30:00 PM 5/1/2011 3:40:00 PM 5/1/2011 3:40:00 PM 5/1/2011 3:40:00 PM 5/1/2011 3:50:00 PM 5/1/2011 3:50:00 PM 5/1/2011 4:00:00 PM 5/1/2011 4:00:00 PM 5/1/2011 4:00:00 PM 5/1/2011 4:00:00 PM 5/1/2011 4:20:00 PM 5/1/2011 4:20:00 PM 5/1/2011 4:20:00 PM 5/1/2011 4:30:00 PM 5/1/2011 4:30:00 PM 5/1/2011 4:30:00 PM 5/1/2011 4:30:00 PM 5/1/2011 4:50:00 PM 5/1/2011 5:00:00 PM 5/1/2011 5:00:00 PM	507.17 465.46 435.07 355.73 365.73 3728.2 291.37 258.82 291.37 224.22 209.68 199.3 191.24 172.04 455.1 131.91 108.09 559.29 61.45 64.4 80.34 80.34 80.34 82.43 99.52 95.98 74.15 66.34
5/1/2011 3:00:00 PM 5/1/2011 3:10:00 PM 5/1/2011 3:10:00 PM 5/1/2011 3:25:00 PM 5/1/2011 3:25:00 PM 5/1/2011 3:25:00 PM 5/1/2011 3:30:00 PM 5/1/2011 3:30:00 PM 5/1/2011 3:30:00 PM 5/1/2011 3:40:00 PM 5/1/2011 3:40:00 PM 5/1/2011 3:50:00 PM 5/1/2011 3:50:00 PM 5/1/2011 3:50:00 PM 5/1/2011 4:00:00 PM 5/1/2011 4:00:00 PM 5/1/2011 4:10:00 PM 5/1/2011 4:20:00 PM 5/1/2011 4:20:00 PM 5/1/2011 4:20:00 PM 5/1/2011 4:20:00 PM 5/1/2011 4:50:00 PM 5/1/2011 5:50:00 PM 5/1/2011 5:50:00 PM	507.17 465.46 435.07 395.73 364.73 28.2 291.37 258.82 291.37 224.22 209.68 199.3 191.24 172.04 145.1 131.91 108.09 592.9 61.45 64.4 80.34 80.34 82.43 99.52 95.98 74.15 66.34
5/1/2011 3:00:00 PM 5/1/2011 3:00:00 PM 5/1/2011 3:10:00 PM 5/1/2011 3:25:00 PM 5/1/2011 3:25:00 PM 5/1/2011 3:25:00 PM 5/1/2011 3:30:00 PM 5/1/2011 3:30:00 PM 5/1/2011 3:30:00 PM 5/1/2011 3:40:00 PM 5/1/2011 3:40:00 PM 5/1/2011 3:50:00 PM 5/1/2011 3:50:00 PM 5/1/2011 3:50:00 PM 5/1/2011 4:00:00 PM 5/1/2011 5:00:00 PM	507.17 465.46 435.07 395.73 364.73 228.22 291.37 258.82 2373.32 224.22 209.68 199.3 191.24 172.04 445.1 131.91 108.09 59.29 61.45 46.44 80.34 80.34 82.43 99.52 99.52 95.98 74.15 66.34 46.62 56.34
5/1/2011 3:00:00 PM 5/1/2011 3:10:00 PM 5/1/2011 3:10:00 PM 5/1/2011 3:25:00 PM 5/1/2011 3:25:00 PM 5/1/2011 3:25:00 PM 5/1/2011 3:30:00 PM 5/1/2011 3:30:00 PM 5/1/2011 3:30:00 PM 5/1/2011 3:40:00 PM 5/1/2011 3:40:00 PM 5/1/2011 3:50:00 PM 5/1/2011 3:50:00 PM 5/1/2011 3:50:00 PM 5/1/2011 4:00:00 PM 5/1/2011 4:00:00 PM 5/1/2011 4:10:00 PM 5/1/2011 4:20:00 PM 5/1/2011 4:20:00 PM 5/1/2011 4:20:00 PM 5/1/2011 4:20:00 PM 5/1/2011 4:50:00 PM 5/1/2011 5:50:00 PM 5/1/2011 5:50:00 PM	507.17 465.46 435.07 395.73 395.73 328.2 291.37 253.82 291.37 224.22 209.68 209.68 199.3 191.24 172.04 145.1 131.91 108.09 592.9 61.45 46.44 80.34 80.34 82.43 99.52 99.52 99.52 99.52 99.52 66.34 66.34 66.34 66.34 66.34
5/1/2011 3:00:00 PM 5/1/2011 3:00:00 PM 5/1/2011 3:10:00 PM 5/1/2011 3:20:00 PM 5/1/2011 3:25:00 PM 5/1/2011 3:25:00 PM 5/1/2011 3:25:00 PM 5/1/2011 3:30:00 PM 5/1/2011 3:45:00 PM 5/1/2011 3:45:00 PM 5/1/2011 3:45:00 PM 5/1/2011 3:55:00 PM 5/1/2011 4:00:00 PM 5/1/2011 4:00:00 PM 5/1/2011 4:00:00 PM 5/1/2011 4:15:00 PM 5/1/2011 4:25:00 PM 5/1/2011 4:55:00 PM 5/1/2011 4:55:00 PM 5/1/2011 4:55:00 PM 5/1/2011 4:55:00 PM 5/1/2011 5:55:00 PM	507.17 465.46 435.07 355.73 36.73 328.2 291.37 258.82 291.37 258.82 227.32 209.68 209.68 199.3 191.24 172.04 145.11 108.09 559.29 61.45 4.62 4.80 335 4.64 4.66 335 4.66 345 4.66 335 4.66 345 4.66 355 4.66 365 466 365 466 365 365 366 366 367 367 374.15
5/1/2011 3:00:00 PM 5/1/2011 3:00:00 PM 5/1/2011 3:10:00 PM 5/1/2011 3:20:00 PM 5/1/2011 3:20:00 PM 5/1/2011 3:25:00 PM 5/1/2011 3:25:00 PM 5/1/2011 3:30:00 PM 5/1/2011 3:40:00 PM 5/1/2011 3:40:00 PM 5/1/2011 3:40:00 PM 5/1/2011 3:50:00 PM 5/1/2011 3:50:00 PM 5/1/2011 4:00:00 PM 5/1/2011 4:00:00 PM 5/1/2011 4:00:00 PM 5/1/2011 4:15:00 PM 5/1/2011 4:20:00 PM 5/1/2011 4:20:00 PM 5/1/2011 4:20:00 PM 5/1/2011 4:30:00 PM 5/1/2011 4:30:00 PM 5/1/2011 4:30:00 PM 5/1/2011 4:50:00 PM 5/1/2011 5:00:00 PM	507.17 465.46 435.07 395.73 395.73 328.2 291.37 228.82 291.37 224.22 209.68 199.3 191.24 172.04 145.1 131.91 108.09 59.29 61.45 64.4 80.34 80.34 80.34 80.34 80.34 80.34 80.34 80.34 80.34 80.34 80.34 80.34 80.34 80.34 80.34 80.34 80.34 80.34 80.34 80.34 80.34 80.34 80.34 80.34 80.34 80.34 80.34 80.34 80.34 80.34 80.34 80.34 80.34 80.34 80.34 80.34 80.34 80.34 80.34 80.34 80.34 80.34 80.34 80.34 80.34 80.34 80.34 80.34 80.34 80.34 80.34 80.34 80.34 80.34 80.34 80.34 80.34 80.34 80.34 80.34 80.34 80.34 80.34 80.34 80.34 80.34 80.34 80.34 80.34 80.34 80.34 80.34 80.34 80.34 80.34 80.34 80.34 80.34 80.34 80.34 80.34 80.34 80.34 80.34 80.34 80.34 80.34 80.34 80.34 80.34 80.34 80.34 80.34 80.34 80.34 80.34 80.34 80.34 80.34 80.34 80.34 80.34 80.34 80.34 80.34 80.34 80.34 80.34 80.34 80.34 80.34 80.34 80.34 80.34 80.34 80.34 80.34 80.34 80.34 80.34 80.34 80.34 80.34 80.34 80.34 80.34 80.34 80.34 80.34 80.34 80.34 80.34 80.34 80.34 80.34 80.34 80.34 80.34 80.34 80.34 80.34 80.34 80.34 80.34 80.34 80.34 80.34 80.34 80.34 80.34 80.34 80.34 80.34 80.34 80.34 80.34 80.34 80.34 80.34 80.34 80.34 80.34 80.34 80.34 80.34 80.34 80.34 80.34 80.34 80.34 80.34 80.34 80.34 80.34 80.34 80.34 80.34 80.34 80.34 80.34 80.34 80.34 80.34 80.34 80.34 80.34 80.34 80.34 80.34 80.34 80.34 80.34 80.34 80.34 80.34 80.34 80.34 80.34 80.34 80.34 80.34 80.34 80.34 80.34 80.34 80.34 80.34 80.34 80.34 80.34 80.34 80.34 80.34 80.34 80.34 80.34 80.34 80.34 80.34 80.34 80.34 80.34 80.34 80.34 80.34 80.34 80.34 80.34 80.34 80.34 80.34 80.34 80.34 80.34 80.34 80.34 80.34 80.34 80.34 80.34 80.34 80.34 80.34 80.34 80.34 80.34 80.34 80.34 80.34 80.34 80.34 80.34 80.34 80.34 80.34 80.34 80.34 80.34 80.34 80.34 80.34 80.34 80.34 80.34 80.34 80.34 80.34 80.34 80.34 80.34 80.34 80.34 80.34 80.34 80.34 80.34 80.34 80.34 80.34 80.34 80.34 80.34 80.34 80.34 80.34 80.34 80.34 80.34 80.34 80.34 80.34 80.34 80.34 80.34 80.34 80.34 80.34 80.34 80.34 80.34 80.34 80.34 80.34 80.34 80.34 80.34 80.34 80.34 80.34 80.34 80.34 80.34 80.34 80.34 80.34 80.34 80.34 80.34 80.34
5/1/2011 3:00:00 PM 5/1/2011 3:00:00 PM 5/1/2011 3:10:00 PM 5/1/2011 3:20:00 PM 5/1/2011 3:20:00 PM 5/1/2011 3:20:00 PM 5/1/2011 3:25:00 PM 5/1/2011 3:30:00 PM 5/1/2011 3:40:00 PM 5/1/2011 3:40:00 PM 5/1/2011 3:40:00 PM 5/1/2011 3:50:00 PM 5/1/2011 3:50:00 PM 5/1/2011 4:00:00 PM 5/1/2011 4:00:00 PM 5/1/2011 4:00:00 PM 5/1/2011 4:15:00 PM 5/1/2011 4:15:00 PM 5/1/2011 4:20:00 PM 5/1/2011 4:20:00 PM 5/1/2011 4:20:00 PM 5/1/2011 4:50:00 PM 5/1/2011 4:50:00 PM 5/1/2011 4:50:00 PM 5/1/2011 4:50:00 PM 5/1/2011 5:00:00 PM	507.17 465.46 435.07 395.73 395.73 364.73 228.22 291.37 228.82 237.32 224.22 209.68 199.3 191.24 172.04 145.1 131.91 108.09 59.29 61.45 64.4 80.34 80.34 82.43 99.52 99.52 95.98 74.15 66.34 46.62 46.62 22.65 24.15 14.61
5/1/2011 3:00:00 PM 5/1/2011 3:10:00 PM 5/1/2011 3:10:00 PM 5/1/2011 3:20:00 PM 5/1/2011 3:20:00 PM 5/1/2011 3:20:00 PM 5/1/2011 3:30:00 PM 5/1/2011 3:30:00 PM 5/1/2011 3:40:00 PM 5/1/2011 3:40:00 PM 5/1/2011 3:40:00 PM 5/1/2011 3:50:00 PM 5/1/2011 3:50:00 PM 5/1/2011 4:00:00 PM 5/1/2011 4:00:00 PM 5/1/2011 4:10:00 PM 5/1/2011 4:20:00 PM 5/1/2011 4:20:00 PM 5/1/2011 4:20:00 PM 5/1/2011 4:30:00 PM 5/1/2011 4:30:00 PM 5/1/2011 4:50:00 PM 5/1/2011 4:50:00 PM 5/1/2011 5:00:00 PM	507.17 465.46 435.07 395.73 364.73 228.22 291.37 258.82 2373.32 224.22 209.68 199.3 191.24 172.04 145.1 131.91 108.09 59.29 61.45 46.44 80.34 80.34 82.43 99.52 99.52 95.98 74.15 66.34 46.62 35 74.15 66.34 16.61 35 74.15
5/1/2011 3:00:00 PM 5/1/2011 3:10:00 PM 5/1/2011 3:10:00 PM 5/1/2011 3:20:00 PM 5/1/2011 3:20:00 PM 5/1/2011 3:25:00 PM 5/1/2011 3:30:00 PM 5/1/2011 3:30:00 PM 5/1/2011 3:30:00 PM 5/1/2011 3:30:00 PM 5/1/2011 3:40:00 PM 5/1/2011 3:50:00 PM 5/1/2011 3:50:00 PM 5/1/2011 4:00:00 PM 5/1/2011 4:00:00 PM 5/1/2011 4:00:00 PM 5/1/2011 4:20:00 PM 5/1/2011 4:20:00 PM 5/1/2011 4:20:00 PM 5/1/2011 4:30:00 PM 5/1/2011 4:50:00 PM 5/1/2011 4:50:00 PM 5/1/2011 4:50:00 PM 5/1/2011 4:50:00 PM 5/1/2011 5:50:00 PM	507.17 465.46 435.07 336.73 336.73 328.2 291.37 258.82 291.37 258.82 273.22 209.68 209.68 3199.3 191.24 172.04 145.1 131.91 108.09 59.29 61.45 46.42 48.03 48.03 48.03 48.03 48.03 48.03 48.03 48.03 48.03 48.03 48.03 48.03 48.03 48.03 48.03 48.03 48.03 48.03 48.03 48.03 48.03 48.03 48.03 48.03 48.03 48.03 48.03 48.03 48.03 48.03 48.03 48.03 48.03 48.03 48.03 48.03 48.03 48.03 48.03 48.03 48.03 48.03 48.03 48.03 48.03 48.03 48.03 48.03 48.03 48.03 48.03 48.03 48.03 48.03 48.03 48.03 48.03 48.03 48.03 48.03 48.03 48.03 48.03 48.03 48.03 48.03 48.03 48.03 48.03 48.03 48.03 48.03 48.03 48.03 48.03 48.03 48.03 48.03 48.03 48.03 48.03 48.03 48.03 48.03 48.03 48.03 48.03 48.03 48.03 48.03 48.03 48.03 48.03 48.03 48.03 48.03 48.03 48.03 48.03 48.03 48.03 48.03 48.03 48.03 48.03 48.03 48.03 48.03 48.03 48.03 48.03 48.03 48.03 48.03 48.03 48.03 48.03 48.03 48.03 48.03 48.03 48.03 48.03 48.03 48.03 48.03 48.03 48.03 48.03 48.03 48.03 48.03 48.03 48.03 48.03 48.03 48.03 48.03 48.03 48.03 48.03 48.03 48.03 48.03 48.03 48.03 48.03 48.03 48.03 48.03 48.03 48.03 48.03 48.03 48.03 48.03 48.03 48.03 48.03 48.03 48.03 48.03 48.03 48.03 48.03 48.03 48.03 48.03 48.03 48.03 48.03 48.03 48.03 48.03 48.03 48.03 48.03 48.03 48.03 48.03 48.03 48.03 48.03 48.03 48.03 48.03 48.03 48.03 48.03 48.03 48.03 48.03 48.03 48.03 48.03 48.03 48.03 48.03 48.03 48.03 48.03 48.03 48.03 48.03 48.03 48.03 48.03 48.03 48.03 48.03 48.03 48.03 48.03 48.03 48.03 48.03 48.03 48.03 48.03 48.03 48.03 48.03 48.03 48.03 48.03 48.03 48.03 48.03 48.03 48.03 48.03 48.03 48.03 48.03 48.03 48.03 48.03 48.03 48.03 48.03 48.03 48.03 48.03 48.03 48.03 48.03 48.03 48.03 48.03 48.03 48.03 48.03 48.03 48.03 48.03 48.03 48.03 48.03 48.03 48.03 48.03 48.03 48.03 48.03 48.03 48.03 48.03 48.03 48.03 48.03 48.03 48.03 48.03 48.03 48.03 48.03 48.03 48.03 48.03 48.03 48.03 48.03 48.03 48.03 48.03 48.03 48.03 48.03 48.03 48.03 48.03 48.03 48.03 48.03 48.03 48.03 48.03 48.03 48.03 48.03 48.03 48.03 48.03 48.03 48.03 48.03 48.03 48.03 48.03 48.03 48.03 48.03 48.03 48.03 48.03 48.03 4
5/1/2011 3:00:00 PM 5/1/2011 3:10:00 PM 5/1/2011 3:10:00 PM 5/1/2011 3:20:00 PM 5/1/2011 3:20:00 PM 5/1/2011 3:25:00 PM 5/1/2011 3:30:00 PM 5/1/2011 3:30:00 PM 5/1/2011 3:40:00 PM 5/1/2011 3:40:00 PM 5/1/2011 3:50:00 PM 5/1/2011 3:50:00 PM 5/1/2011 4:00:00 PM 5/1/2011 5:00:00 PM	507.17 465.46 435.07 336.73 336.73 328.2 291.37 255.82 227.32 224.22 209.68 319.34 191.24 172.04 145.1 131.91 108.09 59.29 61.45 4.45 4.40 4.45 4.40 4.45 4.40 4.45 4.40 4.45 4.40 4.45 4.40 4.45 4.40 4.45 4.40 4.45 4.40 4.46 4.46 4.46 4.46 4.46 4.46 4.46
5/1/2011 3:00:00 PM 5/1/2011 3:10:00 PM 5/1/2011 3:10:00 PM 5/1/2011 3:20:00 PM 5/1/2011 3:20:00 PM 5/1/2011 3:20:00 PM 5/1/2011 3:20:00 PM 5/1/2011 3:30:00 PM 5/1/2011 3:30:00 PM 5/1/2011 3:40:00 PM 5/1/2011 3:40:00 PM 5/1/2011 3:50:00 PM 5/1/2011 3:50:00 PM 5/1/2011 4:00:00 PM 5/1/2011 4:00:00 PM 5/1/2011 4:15:00 PM 5/1/2011 4:20:00 PM 5/1/2011 4:20:00 PM 5/1/2011 4:30:00 PM 5/1/2011 5:50:00 PM 5/1/2011 5:30:00 PM 5/1/2011 5:50:00 PM 5/1/2011 5:50:00 PM	507.17 465.46 435.07 395.73 364.73 328.2 291.37 258.82 291.37 258.82 209.68 209.68 199.3 191.24 172.04 145.1 131.91 108.09 59.29 61.45 44.4 9.93 42.43 99.52 99.52 95.98 46.62 46.62 35 46.62 35 24.15 46.62 35 5.97 4.15 5.97

5/1/2011 6:20:00 PM	6.71
5/1/2011 6:25:00 PM	7.38
5/1/2011 6:30:00 PM	6.57
5/1/2011 6:35:00 PM	7.5
5/1/2011 6:40:00 PM	7.77
5/1/2011 6:45:00 PM	7.11
5/1/2011 6:50:00 PM	4.05
5/1/2011 6:55:00 PM	2.72
5/1/2011 7:00:00 PM	1.67
5/1/2011 7:05:00 PM	0.83
5/1/2011 7:10:00 PM	0.34
5/1/2011 7;15;00 PM	0,45
5/1/2011 7:20:00 PM	0.02
5/1/2011 7:25:00 PM	0.02
5/1/2011 7:30:00 PM	0
5/1/2011 7:35:00 PM	0
5/1/2011 7:40:00 PM	0.11
5/1/2011 7:45:00 PM	0
5/1/2011 7:50:00 PM	0
5/1/2011 7:55:00 PM	0.02
5/1/2011 8:00:00 PM	0.02

APPENDIX B: Solar Calculations for 1 Day at Universiti Teknologi Petronas

Latitude (+ to N) Langitude (+ to E) Longitude (+ t						
Latitude (+ to N) Langitude (+ to E) Longitude (+ t			0:06:00	-22,70744836	-64,22342939	222.9838695
Longstude (+ to E)	Latitude (+ to N)	4.386				220.7406581
0.30.00	• •	100.979	0:18:00	-22.70656522	-66.17401986	218.3013017
Date	Time Zone (+ to E)	8	0:24:00			215.6526051
0-042-00 - 22-0079737 - 69-3944433						212.78311
22.5	Date	1/5/2011				209.6843348
1.00.00						206.3522915
22.55  1.00.000  2.27.0034072; 70.999696977 15.00.005  1.00.000  2.27.0031074; 77.13252609 19.0865  1.10.000  2.27.00310746 -71.5525465  1.10.000  2.27.00310746 -71.5525465  1.10.000  2.27.0031074 -71.6573799 18.2.00  1.24.00  2.27.003111 -71.5673799 18.2.00  1.24.00  2.27.003111 -71.56800202 177.800  1.24.00  2.27.003111 -71.56800202 177.800  1.24.00  2.27.003111 -71.5525465  1.24.00  2.27.003111 -71.5525465  1.24.00  2.27.003111 -71.5525465  1.24.00  2.27.003111 -71.5525465  1.24.00  2.27.003111 -71.5525465  1.24.00  2.27.003111 -71.5525465  1.24.00  2.27.003111 -71.5525465  1.24.00  2.27.003111 -71.5525465  1.24.00  2.27.003111 -71.5525465  1.24.00  2.27.003111 -71.5525465  1.24.00  2.27.003111 -71.5525465  1.24.00  2.26.9948134 -70.0229114 157.11  2.27.00  2.26.9948134 -70.0229114 157.11  2.24.00  2.26.9948134 -70.0229114 157.11  2.24.00  2.26.99770516 -66.80229961 144.33  2.24.00  2.26.99770516 -66.2229961 144.33  2.24.00  2.26.99770516 -6.2229961 144.33  2.24.00  2.26.99770516 -6.2229961 144.33  2.24.00  2.26.99770516 -6.2229961 144.33  2.24.00  2.26.99770516 -6.2229961 144.33  2.24.00  2.26.993899 -61.00982701 131.00  2.24.00  2.26.993899 -61.00982701 131.00  2.24.00  2.26.993899 -61.00982701 131.00  2.26.993899 -61.00982701 131.00  2.26.993899 -61.00982701 131.00  2.26.993899 -61.00982701 131.00  2.26.993899 -61.00982701 131.00  2.26.993899 -61.00982701 131.00  2.26.993899 -61.00982701 131.00  2.26.993899 -61.00982701 131.00  2.26.993899 -61.00982701 131.00  2.26.993899 -61.00982701 131.00  2.26.993899 -61.00982701 131.00  2.26.993899 -61.00982701 131.00  2.26.993899 -61.00982701 131.00  2.26.993899 -61.00982701 131.00  2.26.993899 -61.00982701 131.00  2.26.993899 -61.00982701 131.00  2.26.993899 -61.00982701 131.00  2.26.993899 -61.00982701 131.00  2.26.993899 -61.00982701 131.00  2.26.993899 -61.00982701 131.00  2.26.993899 -61.00982701 131.00  2.26.993899 -61.00982701 131.00  2.26.993899 -61.00982701 131.00  2.26.993899 -61.00982701 131.00  2.26.993899 -61.00982701 131.00  2.26.993899 -61.00982701 13	-22.5	and and the state of the state				
1.06-00	45 445 111 11 11 11 11 11 11 11 11 11 11 11 1	21 23	***************************************			195.0199785
112.00   22.7038464   71.5525362   186.77     118.00   22.7016965   71.6803202   177.80     124.00   22.7016965   71.6803202   177.80     124.00   22.7016965   71.6803202   177.80     125.00   22.703554   71.5802055   173.43     136.00   22.700865   70.5934226   164.88     148.00   22.6992506   70.595471   150.99     148.00   22.6992506   70.595471   150.99     154.00   22.69948134   70.0129114   157.12     154.00   22.69948134   70.0129114   157.12     154.00   22.69948134   70.0129114   157.12     154.00   22.69948134   70.0129114   157.12     154.00   22.69948134   70.0129114   157.12     154.00   22.69948134   70.0129114   157.12     100   22.699360   22.69859851   46.86973537   150.31     100   22.699360   22.69859851   46.86973537   150.31     100   22.697360   46.86973537   150.31     100   22.697360   46.86973537   150.31     100   22.697360   46.86973537   150.31     100   22.697360   46.86973537   150.31     100   22.697360   46.86973537   150.31     100   22.697360   46.86973537   150.31     100   22.697360   46.86973537   150.31     100   22.697360   46.86973537   150.31     130   22.697360   46.86973537   130.01     130   22.697360   46.86973537   130.01     130   22.697360   46.86973537   130.01     130   22.697360   46.86973537   130.01     130   22.697360   46.86973537   130.01     130   22.697360   46.86973537   130.01     130   22.697360   46.86973537   130.01     130   22.697360   46.86973537   130.01     130   22.697360   46.86973537   130.01     130   22.697360   46.86973530   120.60     130   22.697360   46.86973530   120.60     130   22.697360   46.86973530   120.60     130   22.697360   46.86973530   120.60     130   22.697360   46.86973530   120.60     130   22.697360   48.8697350   120.60     130   22.697360   22.697360   48.8697370   130.00     130   22.697360   22.697360   48.8697370   130.00     130   22.697360   22.697360   48.8697370   130.00     130   22.697360   22.697360   48.8699771   135.00     130   22.697360   22.6973750   48.8699771   135.00     130   22.6973750   23.698	-22.55 <del>ਜ ਜ ਜ</del>	<del></del>				190.8632971
118.00	The state of the s	<u> </u>				186.5751315
124.00	-22.6					182.2040403
136.00					-71.66809202	177.8044228
1.42.00	-22.65		1:30:00	-22.70125544	-71.55420555	173.4327614
144.200	22.7		1:36:00	-22.70081211	-71.32797609	169.1434962
154.00	-22.7					164.9852601
1.594,00	-22.75					160.9980923
2.06:00						157.2119547
2:12:00	300					153.6465404 150.3121061
2:18:00 -22.69770516 -67.08229961 144.38 2:24:00 -22.69726079 -66.18272354 141.68 2:30:00 -22.69631629 65.2098222 139.244 2:36:00 -22.69631629 65.2098222 139.244 2:36:00 -22.695269 63.19366475 134.938 2:40:00 -22.695269 -63.19366475 134.938 2:48:00 -22.6952699 -63.19366475 134.938 3:00:00 -22.6952699 -61.00982701 131.30 3:00:00 -22.6953699 -61.00982701 131.30 3:00:00 -22.69544655 -58.71045267 128.33 3:12:00 -22.69370114 -57.5251693 126.88 3:18:00 -22.69370114 -57.5251693 126.88 3:18:00 -22.69370114 -57.5251693 126.88 3:18:00 -22.69370115 -58.55562216 123.43 3:30:00 -22.69370115 -58.55562216 123.43 3:30:00 -22.69370115 -58.55562216 123.43 3:30:00 -22.69187213 -58.55562216 123.43 3:30:00 -22.69187213 -58.55562216 123.43 3:30:00 -22.69187213 -58.55562216 123.43 3:34:00 -22.6919713 -51.3330943 121.56 3:48:00 -22.6919713 -51.3330943 121.56 3:48:00 -22.69167213 -51.3330943 121.56 3:48:00 -22.69167213 -51.3330943 121.56 3:40:00 -22.69167213 -51.3330943 121.56 3:40:00 -22.69167213 -51.3330943 121.56 3:40:00 -22.69856658 -46.15419745 118.93 4:10:00 -22.69856658 -46.15419745 118.93 4:10:00 -22.69859990 -48.8765997 119.95 4:10:00 -22.69859909 -48.8765997 119.95 4:10:00 -22.69859909 -48.8765997 115.57 4:24:00 -22.68854605 -36.80776159 115.57 4:24:00 -22.68874557 -38.5556332 114.23 4:24:00 -22.68874557 -38.5556332 114.23 5:50:00 -22.68874557 -33.5565332 115.59 5:50:00 -22.6857657 -37.2553713 115.89 5:50:00 -22.6857657 -37.2553713 115.89 5:50:00 -22.6857657 -37.2553713 115.89 5:50:00 -22.6857657 -37.2553713 115.89 5:50:00 -22.6857657 -37.2553713 115.89 5:50:00 -22.68676577 -30.956532 114.35 5:50:00 -22.68676577 -30.956532 114.35 5:50:00 -22.68876577 -30.956532 114.35 5:50:00 -22.68676579 -37.2553713 115.89 5:50:00 -22.68676579 -37.2553713 115.89 5:50:00 -22.68676579 -37.2553713 115.89 5:50:00 -22.68676579 -37.2553713 115.89 5:50:00 -22.68676579 -37.2553713 115.89 5:50:00 -22.6867779 -30.6510648 112.59 5:40:00 -22.6867779 -30.6510648 112.59 5:40:00 -22.6867779 -30.6510648 112.59 5:40:00 -22.6867779 -30.6510648 112.59 6:50:00		<u> </u>				147.210944
2:24:00	200					144.3391196
2:30:00		<del>                                     </del>				141.6881883
2:36:00	100					139.2467151
0	100		2:36:00	-22.69637166	-64.2328911	137.0015167
0:00:00 0:00:00:00:00:00:00  2:54:00			2:42:00	-22.6959269	-63.19366475	134.9386139
3:00:00   -22.69459184   -59.87293681   129.70			2:48:00	-22.69548201	-62.11794208	133.043921
3:06:00	0:00:00 0:00:12:00:0018:00:	:00:00:00				131.3037168
3:12:00	-100					129.7049458
3:18:00						128.2353914
3:24:00		-				
3:30:00		<del>                                     </del>				124.493792
3:36:00 -22.69191819 -52.60090108 122.46 3:42:00 -22.69107594 -50.0534311 120.73 3:54:00 -22.69107594 -50.0534311 120.73 3:54:00 -22.690762 -48.76296997 119.96 4:00:00 -22.68916858 -47.4629491 119.25 4:00:00 -22.68986858 -46.15419745 118.59 4:12:00 -22.68926858 -44.83753423 117.99 4:18:00 -22.68929867 -44.83753423 117.99 4:18:00 -22.68879002 -43.51369325 117.42 4:24:00 -22.68879030 -43.51369325 117.42 4:24:00 -22.68874693 -40.84704914 116.43 4:36:00 -22.68748934 -40.84704914 116.43 4:36:00 -22.68709435 -38.15879971 115.57 4:48:00 -22.686700435 -38.15879971 115.57 4:48:00 -22.68655685 -36.80776159 115.19 4:54:00 -22.68655685 -36.80776159 115.19 4:54:00 -22.68656147 -34.09387182 114.55 5:00:00 -22.6856147 -34.09387182 114.53 5:50:000 -22.68521359 -32.73172306 114.23 5:512:00 -22.68521359 -32.73172306 114.23 5:512:00 -22.6843743 -29.9856312 113.72 5:524:00 -22.6834075 -77.25537133 113.30 5:36:00 -22.68374075 -77.25537133 113.30 5:36:00 -22.68252355 -42.6001512 112.96 5:42:00 -22.68252355 -42.5001512 112.96 5:54:00 -22.68252355 -42.5001512 112.96 5:54:00 -22.6827275 -77.25537133 113.20 5:54:00 -22.6827275 -77.25537133 113.20 5:54:00 -22.6827275 -77.25537133 113.20 5:54:00 -22.6827275 -77.25537133 113.20 5:54:00 -22.6827275 -77.25537133 113.20 5:54:00 -22.6827275 -77.25537133 113.20 5:54:00 -22.6827275 -77.25537133 113.20 5:54:00 -22.6827275 -77.25537133 113.20 5:54:00 -22.6827275 -77.25537133 113.20 5:54:00 -22.6827275 -77.25537133 113.20 5:54:00 -22.6827275 -77.25537133 113.20 5:54:00 -22.6827275 -77.25537133 113.20 5:54:00 -22.6827275 -77.55537133 113.20 5:54:00 -22.6827275 -77.55537133 113.20 5:54:00 -22.6827275 -77.55537133 113.20 5:54:00 -22.6827275 -77.55537133 113.20 5:54:00 -22.6827275 -77.55537133 113.20						123.4374888
3:42:00						122.4630728
3:54:00 -22.69057962						121.5635838
4:00:00       -22.69013316       -47.4629491       119.25         4:06:00       -22.6896658       -46.15419745       118.59         4:12:00       -22.68923987       -44.83753423       117.99         4:18:00       -22.68879302       -43.51369325       117.42         4:24:00       -22.68834605       -42.18333366       116.91         4:30:00       -22.68789894       -40.84704914       116.43         4:36:00       -22.6870435       -38.15879971       115.57         4:42:00       -22.68700435       -38.15879971       115.57         4:48:00       -22.68655685       -36.80776159       115.19         4:54:00       -22.68610923       -35.45266332       114.85         5:00:00       -22.6856147       -34.09387182       114.53         5:12:00       -22.68456147       -34.09387182       114.23         5:12:00       -22.68476557       -31.36652553       113.97         5:18:00       -22.68431743       -29.99856312       113.72         5:24:00       -22.68431743       -29.99856312       113.50         5:36:00       -22.68297222       -25.88060798       113.12         5:42:00       -22.68292725       -25.88060798       113.12 <td></td> <td></td> <td>3:48:00</td> <td>-22.69102594</td> <td>-50.05334311</td> <td>120.7327547</td>			3:48:00	-22.69102594	-50.05334311	120.7327547
4:06:00       -22.68968658       -46.15419745       118.594         4:12:00       -22.68923987       -44.83753423       117.992         4:18:00       -22.6887902       -43.51369325       117.422         4:24:00       -22.68834605       -42.183333366       116.911         4:30:00       -22.68789894       -40.84704914       116.43         4:36:00       -22.68700435       -38.15879971       115.57         4:48:00       -22.68700435       -38.15879971       115.57         4:48:00       -22.6865685       -36.80776159       115.15         4:54:00       -22.68610923       -35.45266332       114.85         5:00:00       -22.68521359       -32.73172306       114.53         5:06:00       -22.68521359       -32.73172306       114.53         5:18:00       -22.68476557       -31.36652553       113.972         5:18:00       -22.68431743       -29.99856312       113.72         5:24:00       -22.68431743       -29.99856312       113.50         5:30:00       -22.68329725       -27.25337133       113.50         5:30:00       -22.68329725       -27.25337133       113.50         5:34:00       -22.68252355       -24.50401512       112.51						119.9649462
4:12:00       -22.68923987       -44.83753423       117.99         4:18:00       -22.68879302       -43.51369325       117.42         4:24:00       -22.68834605       -42.18333366       116.91         4:30:00       -22.6879894       -40.84704914       116.43         4:36:00       -22.687504171       -39.50537594       115.98         4:42:00       -22.68700435       -38.15879971       115.57         4:48:00       -22.6865685       -36.80776159       1115.19         4:54:00       -22.686560923       -35.45266332       114.85         5:00:00       -22.68566147       -34.09387182       114.55         5:06:00       -22.68521359       -32.73172306       114.23         5:12:00       -22.68476557       -31.36652553       113.97         5:12:00       -22.68431743       -29.99856312       113.57         5:24:00       -22.683431743       -29.99856312       113.57         5:36:00       -22.6832975       -27.25837133       113.30         5:36:00       -22.68252355       -24.50401512       112.96         5:48:00       -22.68252355       -24.50401512       112.81         5:54:00       -22.68072759       -18.9829695       112.49						119.2550855
4:18:00       -22.68879302       -43.51369325       117.42:         4:24:00       -22.68834605       -42.18333366       116.91         4:30:00       -22.68789894       -40.84704914       116.43         4:36:00       -22.68700435       -38.15879971       115.98         4:42:00       -22.68700435       -38.15879971       115.57         4:48:00       -22.68655685       -36.80776159       115.19         4:54:00       -22.68656147       -34.09387182       114.85         5:06:00       -22.68521359       -32.73172306       114.23         5:12:00       -22.68476557       -31.36652553       113.97         5:18:00       -22.68431743       -29.99856312       113.72         5:24:00       -22.68384916       -28.62809771       113.5         5:36:00       -22.68342075       -27.25537133       113.30         5:36:00       -22.68342075       -27.25537133       113.12         5:42:00       -22.6829722       -25.88060798       113.12         5:40:00       -22.6829722       -25.88060798       113.12         5:40:00       -22.6817677       -23.12578477       112.81         5:54:00       -22.6817677       -23.6510648       112.69					<del></del>	118.5986093
4:24:00       -22.68834605       -42.18333366       116.910         4:30:00       -22.68789894       -40.84704914       116.430         4:36:00       -22.6875171       -39.50537594       115.981         4:42:00       -22.68655685       -38.1879971       115.57         4:48:00       -22.68655685       -36.80776159       115.19         4:54:00       -22.68656923       -35.45266332       114.85         5:00:00       -22.68566147       -34.09387182       114.53         5:06:00       -22.685476557       -31.36652553       113.97         5:18:00       -22.68431743       -29.99856312       113.57         5:24:00       -22.68431743       -29.99856312       113.50         5:30:00       -22.68386916       -28.62809771       113.5         5:30:00       -22.68386916       -28.62809771       113.30         5:36:00       -22.68297222       -25.88060798       113.12         5:48:00       -22.6827476       -23.12578477       112.81         5:54:00       -22.6827476       -23.12578477       112.81         5:54:00       -22.68162583       -21.74609426       112.69         6:00:00       -22.68172793       -18.9829695       112.49 </td <td></td> <td><b> </b></td> <td></td> <td></td> <td></td> <td>117.9914107</td>		<b> </b>				117.9914107
4:30:00       -22.68789894       -40.84704914       116.436         4:36:00       -22.68745171       -39.50537594       115.98         4:42:00       -22.6870435       -38.15879971       115.98         4:48:00       -22.68655685       -36.80776159       115.11         4:54:00       -22.68610923       -35.45266332       114.85         5:00:00       -22.68566147       -34.09387182       114.51         5:06:00       -22.68521359       -32.73172306       114.23         5:18:00       -22.68476557       -31.36652553       113.97         5:18:00       -22.68431743       -29.99856312       113.72         5:24:00       -22.68386916       -28.62809771       113.35         5:30:00       -22.68342075       -27.25537133       113.30         5:36:00       -22.68297222       -25.88060798       113.12         5:48:00       -22.68272755       -24.50401512       112.89         5:48:00       -22.68127855       -24.50401512       112.69         5:54:00       -22.68162583       -21.74609426       112.69         6:00:00       -22.68117677       -20.36510648       112.59         6:00:00       -22.680172759       -18.9829695       112.49		<del></del>				116.9104222
4:36:00       -22.68745171       -39.50537594       115.98         4:42:00       -22.68700435       -38.15879971       115.57         4:48:00       -22.68655685       -36.80776159       115.19         4:54:00       -22.68610923       -35.45266332       114.85         5:00:00       -22.685610923       -34.09387182       114.23         5:12:00       -22.68521359       -32.73172306       114.23         5:12:00       -22.68476557       -31.36652553       113.97         5:18:00       -22.68431743       -29.99856312       113.72         5:24:00       -22.68386916       -28.62809771       113.5         5:30:00       -22.68324075       -27.25537133       113.30         5:36:00       -22.68297222       -25.88060798       113.12         5:42:00       -22.68252355       -24.50401512       112.81         5:54:00       -22.68207476       -23.12578477       112.81         5:54:00       -22.68162583       -21.74609426       112.69         6:00:00       -22.68072759       -18.982695       112.49         6:12:00       -22.68072759       -18.982695       112.36         6:30:00       -22.67982886       -16.21575736       112.36 <td></td> <td> </td> <td></td> <td></td> <td></td> <td>116.4302979</td>						116.4302979
4:48:00       -22.68655685       -36.80776159       115.19         4:54:00       -22.68610923       -35.45266332       114.85         5:00:00       -22.68566147       -34.09387182       114.5         5:06:00       -22.68521359       -32.73172306       114.23         5:12:00       -22.68476557       -31.36652553       113.72         5:12:00       -22.68431743       -29.99856312       113.72         5:24:00       -22.68386916       -28.62809771       113.5         5:30:00       -22.68382075       -27.25537133       113.30         5:36:00       -22.68297222       -25.88060798       113.12         5:42:00       -22.68252355       -24.50401512       112.96         5:48:00       -22.68207476       -23.12578477       112.81         5:54:00       -22.68162583       -21.74609426       112.69         6:00:00       -22.6817677       -20.36510648       112.59         6:12:00       -22.68072759       -18.9829695       112.49         6:12:00       -22.68027827       -17.59981533       112.49         6:18:00       -22.67982883       -16.21575736       112.31         6:36:00       -22.67892955       -14.83088567       112.31 <td></td> <td><del></del></td> <td></td> <td></td> <td></td> <td>115.9867081</td>		<del></del>				115.9867081
4:54:00       -22.68610923       -35.45266332       114.85         5:00:00       -22.68566147       -34.09387182       114.51         5:06:00       -22.68521359       -32.73172306       114.23         5:12:00       -22.68476557       -31.36652553       113.97         5:18:00       -22.68347043       -29.98856312       113.72         5:24:00       -22.68386916       -28.62809771       113.50         5:30:00       -22.68342075       -27.25537133       113.30         5:36:00       -22.68297222       -25.88060798       113.12         5:42:00       -22.68252355       -24.50401512       112.96         5:48:00       -22.68207476       -23.12578477       112.81         5:54:00       -22.6812583       -21.74609426       112.69         6:00:00       -22.68077279       -20.36510648       112.5         6:00:00       -22.68072729       -18.9829695       112.49         6:12:00       -22.68027827       -17.59981533       112.42         6:18:00       -22.67932925       -14.83088567       112.31         6:30:00       -22.67892955       -13.44525892       112.28         6:36:00       -22.67802975       -10.67171895       112.27 <td></td> <td> </td> <td>4:42:00</td> <td>-22.68700435</td> <td>-38.15879971</td> <td>115.5772072</td>			4:42:00	-22.68700435	-38.15879971	115.5772072
5:00:00       -22.68566147       -34.09387182       114.53         5:06:00       -22.68521359       -32.73172306       114.23         5:12:00       -22.68476557       -31.36652553       113.97         5:18:00       -22.68431743       -29.99856312       113.72         5:24:00       -22.68386916       -28.62809771       113.5         5:30:00       -22.68342075       -27.25537133       113.30         5:36:00       -22.68297222       -25.8060798       113.12         5:42:00       -22.68252355       -24.50401512       112.96         5:42:00       -22.68252355       -24.50401512       112.81         5:54:00       -22.68207476       -23.12578477       112.81         5:54:00       -22.68117677       -20.36510648       112.69         6:00:00       -22.68027827       -17.59981533       112.49         6:12:00       -22.68027827       -17.59981533       112.42         6:18:00       -22.67982888       -16.21575736       112.36         6:30:00       -22.67982889       -16.21575736       112.31         6:30:00       -22.67892955       -13.44525892       112.28         6:36:300       -22.67847971       -12.05888986       112.27     <			4:48:00			115.199584
5:06:00       -22.68521359       -32.73172306       114.23         5:12:00       -22.68476557       -31.36652553       113.97         5:18:00       -22.68431743       -29.99856312       113.72         5:24:00       -22.68386916       -28.62809771       113.5         5:30:00       -22.68342075       -27.25537133       113.30         5:36:00       -22.68297222       -25.88060798       113.12         5:42:00       -22.68252355       -24.50401512       112.96         5:48:00       -22.68207476       -23.12578477       112.81         5:54:00       -22.68207476       -23.12578477       112.69         6:00:00       -22.68117677       -20.36510648       112.69         6:00:00       -22.68072759       -18.9829695       112.49         6:12:00       -22.68027827       -17.59981533       112.42         6:18:00       -22.67982883       -16.21575736       112.36         6:24:00       -22.67937925       -14.83088567       112.31         6:30:00       -22.67847971       -12.05888986       112.27         6:36:00       -22.67802975       -10.67171895       112.27						114.8518396
5:12:00       -22.68476557       -31.36652553       113.97         5:18:00       -22.68431743       -29.99856312       113.72         5:24:00       -22.68386916       -28.62809771       113.50         5:30:00       -22.68342075       -27.25537133       113.30         5:36:00       -22.68297222       -25.88060798       113.12         5:42:00       -22.68252355       -24.50401512       112.96         5:48:00       -22.68207476       -23.12578477       112.81         5:54:00       -22.68162583       -21.74609426       112.69         6:00:00       -22.6817677       -20.36510648       112.50         6:06:00       -22.68072759       -18.9829695       112.49         6:12:00       -22.68027827       -17.59981533       112.49         6:18:00       -22.67982883       -16.21575736       112.31         6:30:00       -22.67982883       -16.21575736       112.31         6:30:00       -22.67892955       -13.44525892       112.28         6:36:00       -22.67847971       -12.05888986       112.27         6:42:00       -22.67802975       -10.67171895       112.27						114.532166
5:18:00       -22.68431743       -29.99856312       113.72         5:24:00       -22.68386916       -28.62809771       113.50         5:30:00       -22.68342075       -27.25537133       113.30         5:36:00       -22.68297222       -25.88060798       113.12         5:42:00       -22.68252355       -24.50401512       112.96         5:48:00       -22.68207476       -23.12578477       112.81         5:54:00       -22.68162583       -21.74609426       112.69         6:00:00       -22.6817677       -20.36510648       112.50         6:06:00       -22.68072759       -18.9829695       112.49         6:12:00       -22.68027827       -17.59981533       112.49         6:18:00       -22.67982883       -16.21575736       112.36         6:24:00       -22.67982883       -16.21575736       112.31         6:30:00       -22.67892955       -13.44525892       112.28         6:36:00       -22.67847971       -12.05888986       112.27         6:42:00       -22.67802975       -10.67171895       112.27		<u> </u>				114.2389268
5:24:00       -22.68386916       -28.62809771       113.5         5:30:00       -22.68342075       -27.25537133       113.30         5:36:00       -22.68297222       -25.88060798       113.12         5:42:00       -22.68252355       -24.50401512       112.96         5:48:00       -22.68207476       -23.12578477       112.81         5:54:00       -22.68162583       -21.74609426       112.69         6:00:00       -22.6817677       -20.36510648       112.50         6:06:00       -22.68072759       -18.9829695       112.49         6:12:00       -22.68072759       -18.9829695       112.49         6:18:00       -22.67982883       -16.21575736       112.36         6:24:00       -22.67937925       -14.83088567       112.31         6:30:00       -22.67892955       -13.44525892       112.28         6:36:00       -22.67847971       -12.05888986       112.27         6:42:00       -22.67802975       -10.67171895       112.27		<b> </b>				113.9706409 113.7259679
\$:30:00       -22.68342075       -27.25537133       113.30         \$:36:00       -22.68297222       -25.88060798       113.12         \$:42:00       -22.68252355       -24.50401512       112.96         \$:48:00       -22.68207476       -23.12578477       112.81         \$:554:00       -22.68162583       -21.74609426       112.69         \$:00:00       -22.6817677       -20.36510648       112.5         \$:00:00       -22.68072759       -18.9829695       112.49         \$:12:00       -22.68027827       -17.59981533       112.49         \$:18:00       -22.67982883       -16.21575736       112.36         \$:24:00       -22.67937925       -14.83088567       112.31         \$:30:00       -22.67892955       -13.44525892       112.28         \$:36:300       -22.67847971       -12.05888986       112.27         \$:42:00       -22.67802975       -10.67171895       112.27		-				113.503693
5:36:00     -22.68297222     -25.88060798     113.12       5:42:00     -22.68252355     -24.50401512     112.96       5:48:00     -22.68207476     -23.12578477     112.81       5:54:00     -22.68162583     -21.74609426     112.69       6:00:00     -22.68117677     -20.36510648     112.5       6:06:00     -22.68072759     -18.9829695     112.49       6:12:00     -22.68027827     -17.59981533     112.42       6:18:00     -22.67982883     -16.21575736     112.31       6:24:00     -22.67937925     -14.83088567     112.31       6:30:00     -22.67892955     -13.44525892     112.28       6:36:00     -22.67847971     -12.05888986     112.27       6:42:00     -22.67802975     -10.67171895     112.27		<b>}</b>				113.302719
5:42:00     -22.68252355     -24.50401512     112.966       5:48:00     -22.68207476     -23.12578477     112.81       5:54:00     -22.6816283     -21.74609426     112.69       6:00:00     -22.68117677     -20.36510648     112.5       6:06:00     -22.68072759     -18.9829695     112.49       6:12:00     -22.68027827     -17.59981533     112.42       6:18:00     -22.67982883     -16.21575736     112.36       6:24:00     -22.67982983     -16.21575736     112.36       6:30:00     -22.67892955     -14.83088567     112.31       6:30:00     -22.67892955     -13.44525892     112.28       6:36:00     -22.67847971     -12.05888986     112.27       6:42:00     -22.67802975     -10.67171895     112.27						113.122054
5:54:00       -22.68162583       -21.74609426       112.69         6:00:00       -22.68117677       -20.36510648       112.5         6:06:00       -22.68072759       -18.9829695       112.49         6:12:00       -22.68027827       -17.59981533       112.42         6:18:00       -22.67982888       -16.21575736       112.36         6:24:00       -22.67937925       -14.83088567       112.31         6:30:00       -22.67892955       -13.44525892       112.28         6:36:00       -22.67847971       -12.05888986       112.27         6:42:00       -22.67802975       -10.67171895       112.27			5:42:00	-22.68252355	-24.50401512	112.960801
6:00:00     -22.68117677     -20.36510648     112.5       6:06:00     -22.68072759     -18.9829695     112.49       6:12:00     -22.68027827     -17.59981533     112.42       6:18:00     -22.67982888     -16.21575736     112.36       6:24:00     -22.67937925     -14.83088567     112.31       6:30:00     -22.67892955     -13.44525892     112.28       6:36:00     -22.67847971     -12.05888986     112.27       6:42:00     -22.67802975     -10.67171895     112.27						112.818152
6:06:00     -22.68072759     -18.9829695     112.49       6:12:00     -22.68027827     -17.59981533     112.42       6:18:00     -22.67982883     -16.21575736     112.36       6:24:00     -22.67937925     -14.83088567     112.31       6:30:00     -22.67892955     -13.44525892     112.28       6:36:00     -22.67847971     -12.05888986     112.27       6:42:00     -22.67802975     -10.67171895     112.27		<u> </u>				112.693379
6:12:00     -22.68027827     -17.59981533     112.42       6:18:00     -22.67982883     -16.21575736     112.36       6:24:00     -22.67937925     -14.83088567     112.31       6:30:00     -22.67892955     -13.44525892     112.28       6:36:00     -22.67847971     -12.05888986     112.27       6:42:00     -22.67802975     -10.67171895     112.27		<u> </u>				112.58583
6:18:00     -22.67982883     -16.21575736     112.36       6:24:00     -22.67937925     -14.83088567     112.31       6:30:00     -22.67892955     -13.44525892     112.28       6:36:00     -22.67847971     -12.05888986     112.27       6:42:00     -22.67802975     -10.67171895     112.27		ļ <del></del>		<del></del>		112.4949254
6:24:00     -22.67937925     -14.83088567     112.31       6:30:00     -22.67892955     -13.44525892     112.28       6:36:00     -22.67847971     -12.05888986     112.27       6:42:00     -22.67802975     -10.67171895     112.27		<del> </del>				112,420140
6:30:00     -22.67892955     -13.44525892     112.28       6:36:00     -22.67847971     -12.05888986     112.27       6:42:00     -22.67802975     -10.67171895     112.27						112,361019; 112,317157;
6:36:00     -22.67847971     -12.05888986     112.27       6:42:00     -22.67802975     -10.67171895     112.27		<del> </del>				112.288204
6:42:00 -22.67802975 -10.67171895 112.27		<del> </del>				112.273860
				<del> </del>		112.2738719
6:48:00 -22.67757965 -9.283563944 112.28					المستخب المستعددة	

6:54:00	-22.67712942	-7.894015776	112.3161688
7:00:00	-22.67667907	-6.502202058	112.358167
7:06:00	-22.67622858	-5.106170438	112.4139412
7:12:00	-22.67577797	-3.700922379	112.4834484
7:18:00	-22.67532722 -22.67487635	-2.269681695 -0.704778516	112.5666846 112.6636844
7:24:00 7:30:00	-22.67442534	0.787072511	112.7745204
7:36:00	-22.6739742	2.03266343	112.899304
7:42:00	22.67352294	3.330915352	113.0381848
7:48:00	-22.67307154	4.655849404	113.1913518
7:54:00	-22.67262002	5.99723777	113.3590336
8:00:00	-22.67216836	7.345973672	113.5414999
8:06:00	-22.67171657	8.698687447	113.7390621
8:12:00	-22.67126466	10.0532727	113.9520752
8:18:00	-22.67081261	11,40831939	114.1809394
8:24:00	-22.67036044	12.76284033	114.426102
8:30:00	-22.66990813	14,11610445	114.6880594
8:36:00	-22.66945569	15.46753654	114,9673603
8:42:00	-22.66900313	16.81665668	115.264608
8:48:00	-22.66855043	18.16304267	115.5804636
8:54:00 9:00:00	-22.66809761 -22.66764465	19.50630583 20.84607487	115.9156498 116.27 <del>0</del> 9548
9:06:00	-22.66764465 -22.66719157	20.84607487	116.6472361
9:12:00	-22.66673835	23.51366745	117.045426
9:12:00	-22.666285	24.8407473	117.466536
9:24:00	-22.66583153	26.16283383	117.9116627
9:30:00	-22.66537792	27.47951799	118.3819943
9:36:00	-22.66492419	28.79036772	118.8788163
9:42:00	-22.66447032	30.09492381	119.4035196
9:48:00	-22.66401633	31.39269579	119.9576074
9:54:00	-22.6635622	32.68315767	120.5427035
10:00:00	-22.66310795	33.96574355	121.1605614
10:06:00	-22.66265356	35.23984289	121.8130727
10:12:00	-22.66219905	36.50479541	122.5022771
10:18:00	-22.6617444 -22.66128963	37.75988561 39.0043368	123.230372 123.9997221
10:24:00 10:30:00	-22.66083472	40.23730456	124.8128695
10:36:00	-22.66037969	41.4578697	125.672543
10:42:00	-22.65992452	42,66503052	126,5816665
10:48:00	-22.65946923	43.85769445	127.5433662
10:54:00	-22.65901381	45.03466905	128.5609759
11:00:00	-22.65855825	46,19465231	129.638039
11:06:00	-22.65810257	47.33622236	130.7783068
11:12:00	-22.65764675	48.45782668	131.9857307
11:18:00	-22.65719081	49.55777087	133.2644479
11:24:00	-22.65673474	50.63420732	134.6187572
11:30:00	-22.65627853	<u>51,68512403</u>	136,0530827
11:36:00	-22.6558222	52.70833401	137.5719234
11:42:00	-22.65536574 -22.65490914	53.70146596 54.66195696	139.1797841 140.8810852
11:48:00 11:54:00	-22.65445242 -22.65445242	55,58704812	142,680047
12:00:00	-22.65399557	56.47378452	144.5805472
12:06:00	-22.65353859	57.31902084	146.585947
12:12:00	-22.65308147	58.11943431	148.6988875
12:18:00	-22.65262423	58.87154667	150.9210579
12:24:00	-22.65216686	59.57175704	153.252938
12:30:00	-22.65170936	60.21638699	155.6935353
12:36:00	-22.65125173	60.80173898	158.2401161
12:42:00	-22.65079396	61.32416822	160.8879689
12:48:00 12:54:00	-22.65033607 -22.64987805	51.78016698 62.16645886	163.6302143 166.4576964
13:00:00	-22.6494199 -22.6494199		169,3589808
13:06:00	-22.64896162	62.71857323	172.3204833
13:12:00	-22.64850321	62,87989325	175:326739
13:18:00	-22.64804467	62.9626736	178.3608109
13:24:00	-22.647586	62.96619042	181,4048131
13:30:00	-22.6471272	62.89041229	184.4405155
13:36:00	-22.64666827	62.73600162	187.4499766
13:42:00	-22.64620921	62.50428611	190.4161519
13:48:00		62.19720325	193.3234256
13:54:00	-22.6452907	61.81722298	196.1580336

14:00:00	-22.64483125	61.36725543	198.9083421
14:06:00	-22.64437168	60.85055112	201.56499
14:12:00	-22.64391197	60.27060074	204.1208978
14:18:00	-22.64345213	59.63104009	206.5711672
14:24:00 14:30:00	-22.64299216 -22.64253206	58.93556481 58.18785734	208.9128976 211.1449505
14:30:00	-22.64207184	57.39152724	211.1449505
14:42:00	-22.64161148	56.55006498	215.282697
14:48:00	22.64115099	55,66680805	217.1925482
14:54:00	-22.64069038	54,74491808	219.0005458
15:00:00	-22.64022963	53.78736711	220.7105289
15:06:00	-22.63976876	52.79693144	222.3266938
15:12:00	-22.63930775	51.77619121	223.8534482
15:18:00	-22.63884661	50.72753443	225.2952934
15:24:00	-22.63838535	49.65316404	226.6567321
15:30:00	-22.63792396	48.55510712	227.9421977
15:36:00	-22.63746243	47.43522539	229.1560019
15:42:00	-22.63700078	46.29522632	230.3022977
15:48:00	-22.63653899	45.13667454	231.385054
15:54:00	-22.63607708	43.961003	232.4080405
16:00:00	-22.63561504	42.76952389	233.3748196
16:06:00 16:12:00	-22.63515286	41.5634389	234.2887439 235.1529582
16:12:00 16:18:00	-22.63469056 -22.63422813	40.34384902 39.1117636	235.1529582 235.9704045
16:18:00	-22.63376557	37.86810875	235.9704045
16:30:00	-22.63376557 -22.63330288	36.61373514	237.4757898
16:36:00	-22.63284005	35.34942512	238.1686681
16:42:00	-22.6323771	34.07589926	238.8246758
16:48:00	-22.63191402	32,79382242	239,4458666
16:54:00	-22.63145081	31.50380923	240.0341453
17:00:00	-22.63098747	30.20642925	240.5912775
17:06:00	-22.630524	28.90221169	241.1188987
17:12:00	-22.6300604	27.59164989	241.6185231
17:18:00	-22.62959668	26.27520554	242.0915514
17:24:00	-22.62913282	24.95331282	242.5392789
17:30:00	-22.62866883	23.6263825	242.9629024
17:36:00	-22.62820471	22.29480625	243.363527
17:42:00	-22.62774046	20.95896121	243.7421721
17:48:00 17:54:00	-22.62727609 -22.62681158	19.6192153 18.27593355	244.0997773 244.4372071
18:00:00	-22.62634695	16.92948629	244,7552563
18:06:00	-22.62588218	15.58026015	245.0546537
18:12:00	-22.62541728	14.22867372	245.3360666
18:18:00	-22.62495226	12.8752009	245,600104
18:24:00	-22.6244871	11.52040714	245.8473198
18:30:00	-22.62402182	10.16500772	246.0782158
18:36:00	-22,62355641	8,809963893	246;2932444
18:42:00	-22.62309086	7.456643167	246.4928106
18:48:00	-22.62262519	6.107082228	246.6772742
18:54:00	-22.62215939	4.764349112	246.8469514
19:00:00	-22.62169346	3.437453197	247,0021164
19:06:00 19:12:00	-22.6212274 -22.6207612	2.135889157 0.884274208	247.1430024 247.2698029
19:12:00	-22.6207612	-0.555646196	247.2698029
19:24:00	-22.61982843	-2.153163829	247.4817259
19:30:00	-22.61936185	-3.588821996	247.5670416
19:36:00	-22.61889514	-4.995760113	247.6386583
19:42:00	-22.61842831	-6.392818342	247.6965768
19:48:00	-22.61796134	-7.785435259	247.740759
19:54:00	-22.61749424	-9.175702908	247.7711272
20:00:00	-22.61702701	-10.56454962	247.7875635
20:06:00	-22.61655966	-11.95241074	247.7899082
20:12:00	-22.61609217	-13.33948256	247.7779587
20:18:00	-22;61562455	-14:72583294	247:7514672
20:24:00	-22.61515681	-16.11145465	247.7101393
20:30:00 20:36:00	-22.61468893 -22.61422093	-17.49629306 -18.88026131	247.6536309 247.5815456
20:42:00	-22.61375279	-18.88026131 -20.26324882	247.5815456 247.4934315
20:42:00	-22.61373279 -22.61328453	-20.26324882	247.4934315
20:54:00	-22.61281614	-23.02574805	247.2670073
21:00:00	-22.61234762	-24.40495398	

23:06:00         -22.60247874         -52.54039955         237.7427908           23:12:06         -22.60200757         -53.79849381         256.7782605           23:18:00         -22.60153587         -55.04222037         235.732451           23:24:00         -22.60106424         -56.26993127         234.5976687           23:30:00         -22.60059248         -57.47975532         233.3653889           23:36:00         -22.60012059         -58.66956451         232.0261947           23:42:00         -22.59964858         -59.83693581         230.5697275           23:48:00         -22.59917643         -60.97910847         228.9846616				
21:18:00         -22.61094127         -28.53225715         246.5947506           21:24:00         -22.61047223         -29.90390438         246.3761674           21:30:00         -22.61000306         -31.27310858         246.1353567           21:36:00         -22.60953376         -32.63961183         245.8711184           21:42:00         -22.6096433         -34.00313454         245.5821259           21:48:00         -22.60859477         -35.36337302         245.2669135           21:54:00         :22.60812509         :36.71999648         244.9238616           22:00:00         -22.60765527         -38.07264377         244.5511801           22:06:00         -22.60718532         -39.42091949         244.1468894           22:12:00         -22.60671525         40.76438952         243.7087997           22:18:00         -22.60624504         42.10257593         243.2344866           22:24:00         -22.60577471         -43.4349511         242.7212644           22:30:00         -22.60530424         -44.76093084         242.1661552           22:36:00         -22.60483365         -46.07986659         241.5658554           22:42:00         -22.60436293         47.39103627         240.9166964           22:48:00	21:06:00	-22.61187896	-25.78256944	
21:24:00         -22.61047223         -29.90390438         246.3761674           21:30:00         -22.61000306         -31.27310858         246.1353567           21:36:00         -22.60953376         -32.63961183         245.8711184           21:42:00         -22.60906433         -34.00313454         245.5821259           21:48:00         -22.60859477         -35.36337302         245.2669135           21:54:00         -22.60812509         -36.71999648         244.9238616           22:00:00         -22.60755527         -38.07264377         244.5511801           22:06:00         -22.60718532         -39.42091949         244.1468894           22:12:00         -22.60671525         -40.76438952         243.7087997           22:18:00         -22.606757471         -43.4349511         242.7212644           22:24:00         -22.60577471         -43.4349511         242.7212644           22:36:00         -22.60483365         -46.07986659         241.5658554           22:42:00         -22.60436293         -47.39103627         240.9166964           22:48:00         -22.60389207         -48.69363374         240.214602           22:54:00         -22.60342109         -49.98675657         239.4550408           23:12:06	21:12:00	-22.61141018	-27.15840529	246.7921921
21:30:00         -22.61000306         -31.27310858         246.1353567           21:36:00         -22.60953376         -32.63961183         245.8711184           21:42:00         -22.6096433         -34.00313454         245.5821259           21:48:00         -22.60859477         -35.36337302         245.2669135           21:54:00         :22.60812509         :36.71999648         244.9238616           22:00:00         -22.60765527         -38.07264377         244.5511801           22:06:00         -22.60765527         -38.07264377         244.5511801           22:06:00         -22.60718532         -39.42091949         244.1468894           22:12:00         -22.60671525         -40.76438952         243.7087997           22:18:00         -22.60624504         -42.10257593         243.2344866           22:24:00         -22.60577471         -43.4349511         242.7212644           22:30:00         -22.60530424         -44.76093084         242.1661552           22:36:00         -22.60482365         -46.07986659         241.5658554           22:42:00         -22.60436293         -47.39103627         240.9166964           22:48:00         -22.60389207         -48.69363374         240.214602           22:54:00	21:18:00	-22.61094127	-28.53225715	246,5947506
21:36:00         -22:60953376         -32:63961183         245:8711184           21:42:00         -22:60906433         -34:00313454         245:5821259           21:48:00         -22:60859477         -35:36337302         245:2669135           21:54:00         -22:60812509         -36:71999648         244.9238616           22:00:00         -22:60765527         -38.07264377         244:5511801           22:06:00         -22:60718532         -39.42091949         244.1468894           22:12:00         -22:60671525         -40.76438952         243.7087997           22:18:00         -22:60624504         -42:10257593         243.2344866           22:24:00         -22:60577471         -43.4349511         242.7212644           22:30:00         -22:60530424         -44.76093084         242.1661552           22:36:00         -22:60483365         -46.07986659         241.5658554           22:42:00         -22:604839365         -46.07986659         241.5658554           22:48:00         -22:60389207         -48.69363374         240.9166964           22:48:00         -22:60342109         -49.98675657         239.4550408           23:00:00         -22:60247874         -52.54039955         237.7427908           23:18:00	21:24:00	-22.61047223	-29.90390438	
21:42:00         -22:60906433         -34.00313454         245.5821259           21:48:00         -22:60859477         -35.36337302         245.2669135           21:54:00         -22:60812509         -36.71999648         244.9238616           22:00:00         -22:60765527         -38.07264377         244.5511801           22:06:00         -22:60718532         -39.42091949         244.1468894           22:12:00         -22:60671525         -40.76438952         243.7087997           22:18:00         -22:60624504         -42:10257593         243.2344866           22:24:00         -22:60577471         -43.4349511         242.7212644           22:30:00         -22:60530424         -44.76093084         242.1661552           22:36:00         -22:60433655         -46.07986659         241.5658554           22:42:00         -22:60436293         -47.39103627         240.9166964           22:48:00         -22:60389207         -48.69363374         240.214602           22:54:00         -22:60342109         -49.98675657         239.4550408           23:00:00         -22:6024988         -51.26939181         238.6329725           23:18:00         -22:60247874         -52.54039955         237.7427908           23:18:00	21:30:00	-22.61000306	-31.27310858	246.1353567
21:48:00         -22.60859477         -35.36337302         245.2669135           21:54:00         :22.60812509         :36.71999648         244.9238616           22:00:00         -22.60765527         -38.07264377         244.5511801           22:06:00         -22.60718532         -39.42091949         244.1468894           22:12:00         -22.60671525         -40.76438952         243.7087997           22:18:00         -22.60624504         -42.10257593         243.2344866           22:24:00         -22.6057471         -43.4349511         242.721644           22:30:00         -22.60530424         -44.76093084         242.1661552           22:36:00         -22.60436293         -47.39103627         240.9166964           22:42:00         -22.60436293         -47.39103627         240.9166964           22:48:00         -22.6038207         -48.69363374         240.214602           22:54:00         -22.60342109         -49.98675657         239.4550408           23:00:00         -22.60294998         -51.26939181         238.6329725           23:06:00         -22.60247874         -52.54039955         237.7427908           23:12:00         -22.60153587         -55.04222037         235.732451           23:24:00	21:36:00	-22.60953376	-32.63961183	245.8711184
21:54:00         :22.60812509         :36.71999648         244.9238616           22:00:00         -22.60765527         -38.07264377         244.5511801           22:06:00         -22.60718532         -39.42091949         244.1468894           22:12:00         -22.60671525         -40.76438952         243.7087997           22:18:00         -22.60624504         -42.10257593         243.2344866           22:24:00         -22.60577471         -43.4349511         242.7212644           22:30:00         -22.60530424         -44.76093084         242.1661552           22:36:00         -22.60483365         -46.07986659         241.5658554           22:48:00         -22.60436293         -47.39103627         240.9166964           22:48:00         -22.60389207         -48.69363374         240.214602           22:54:00         -22.60342109         -49.98675657         239.4550408           23:00:00         -22.6024988         -51.26939181         238.6329725           23:06:00         -22.60247874         -52.54039955         237.7427908           23:12:06         -22.602606737         -53.79849381         236.7782665           23:18:00         -22.60153587         -55.0422037         235.732451           23:24:00	21:42:00	-22.60906433	-34.00313454	245.5821259
22:00:00         -22.60765527         -38.07264377         244.5511801           22:06:00         -22.60718532         -39.42091949         244.1468894           22:12:00         -22.60671525         -40.76438952         243.7087997           22:18:00         -22.60624504         -42.10257593         243.2344866           22:24:00         -22.60577471         -43.4349511         242.7212644           22:30:00         -22.60530424         -44.76093084         242.1661552           22:36:00         -22.60483365         -46.07986659         241.5658554           22:42:00         -22.60436293         -47.39103627         240.9166964           22:48:00         -22.60389207         -48.69363374         240.214602           22:54:00         -22.60342109         -49.98675657         239.4550408           23:00:00         -22.60247874         -52.54039955         237.7427908           23:12:06         -22.60247874         -52.54039955         237.7427908           23:18:00         -22.6015387         -55.0422037         235.732451           23:24:00         -22.60153887         -55.0422037         235.732451           23:30:00         -22.60153887         -55.0422037         235.732451           23:39:00	21:48:00	-22.60859477	-35.36337302	245.2669135
22:06:00         -22.60718532         -39.42091949         244.1468894           22:12:00         -22.60671525         -40.76438952         243.7087997           22:18:00         -22.60624504         -42.10257593         243.2344866           22:24:00         -22.60577471         -43.4349511         242.7212644           22:30:00         -22.60530424         -44.76093084         242.1661552           22:36:00         -22.60483365         -46.07986659         241.5658554           22:42:00         -22.60436293         -47.39103627         240.9166964           22:48:00         -22.60389207         -48.69363374         240.214602           22:54:00         -22.60342109         -49.98675657         239.4550408           23:00:00         -22.60247874         -52.540399181         238.6329725           23:06:00         -22.60247874         -52.54039955         237.7427908           23:18:00         -22.6015387         -53.79849381         236.7782665           23:18:00         -22.60163587         -55.0422037         235.732451           23:24:00         -22.60106424         -56.26993127         234.5976687           23:30:00         -22.60012059         -58.66956451         232.0261947           23:42:00	21:54:00	€22.60812509	<b>∌36.71999648</b>	
22:12:00         -22.60671525         -40.76438952         243.7087997           22:18:00         -22.60624504         -42.10257593         243.2344866           22:24:00         -22.60577471         -43.4349511         242.7212644           22:30:00         -22.60530424         -44.76093084         242.1661552           22:36:00         -22.60483365         -46.07986659         241.5658554           22:42:00         -22.60436293         -47.39103627         240.9166964           22:48:00         -22.60389207         -48.69363374         240.214602           22:54:00         -22.60342109         -49.98675657         239.4550408           23:00:00         -22.60247874         -52.540399181         238.6329725           23:10:00         -22.60247874         -52.54039955         237.7427908           23:12:00         -22.60260737         -53.79849381         236.7782605           23:18:00         -22.60153887         -55.0422037         235.732451           23:24:00         -22.60106424         -56.26993127         234.5976687           23:30:00         -22.60012059         -58.66956451         232.0261947           23:42:00         -22.59964858         -59.83693581         230.5697275           23:48:00	22:00:00	-22.60765527	-38.07264377	244.5511801
22:18:00         -22.60624504         -42.10257593         243.2344866           22:24:00         -22.60577471         -43.4349511         242.7212644           22:30:00         -22.60530424         -44.76093084         242.1661552           22:36:00         -22.60483365         -46.07986659         241.5658554           22:42:00         -22.60436293         47.39103627         240.9166964           22:48:00         -22.60389207         -48.69363374         240.214602           22:54:00         -22.60342109         -49.98675657         239.4550408           23:00:00         -22.60294998         -51.26939181         238.6329725           23:06:00         -22.60247874         -52.54039955         237.7427908           23:12:06         -22.60260737         -53.79849381         236.7782605           23:18:00         -22.60153887         -55.04222037         235.732451           23:24:00         -22.60106424         -56.26993127         234.5976687           23:30:00         -22.60012059         -58.66956451         232.0261947           23:42:00         -22.59964858         -59.83693581         230.5697275           23:48:00         -22.5997643         -60.97910847         228.9846616           23:54:00	22:06:00	-22.60718532	-39.42091949	244.1468894
22:24:00         -22.60577471         -43.4349511         242.7212644           22:30:00         -22.60530424         -44.76093084         242.1661552           22:36:00         -22.60483365         -46.07986659         241.5658554           22:42:00         -22.60436293         -47.39103627         240.9166964           22:48:00         -22.60389207         -48.69363374         240.214602           22:54:00         -22.60342109         -49.98675657         239.4550408           23:00:00         -22.60294998         -51.26939181         238.6329725           23:06:00         -22.60247874         -52.54039955         237.7427908           23:12:06         -22.60260737         -53.79849381         236.7782605           23:18:00         -22.60153587         -55.04222037         235.732451           23:24:00         -22.60106424         -56.26993127         234.5976687           23:30:00         -22.600106424         -56.26993127         234.5976687           23:36:00         -22.60012059         -58.66956451         232.0261947           23:42:00         -22.59964858         -59.83693581         230.5697275           23:48:00         -22.59917643         -60.97910847         228.9846616           23:54:00	22:12:00	-22.60671525	-40.76438952	243.7087997
22:30:00         -22:60530424         -44.76093084         242.1661552           22:36:00         -22:60483365         -46.07986659         241.5658554           22:42:00         -22:60436293         -47.39103627         240.9166964           22:48:00         -22:60389207         -48.69363374         240.214602           22:54:00         -22:60342109         -49.98675657         239.4550408           23:00:00         -22:60294998         -51.26939181         238.6329725           23:06:00         -22:60247874         -52.54039955         237.7427908           23:12:06         -22:60260737         -53.79849381         236.7782605           23:18:00         -22:60153587         -55.04222037         235.732451           23:24:00         -22:60106424         -56.26993127         234.5976687           23:30:00         -22:600106424         -56.26993127         234.5976687           23:36:00         -22:60012059         -58.66956451         232.0261947           23:42:00         -22:59964858         -59.83693581         230.5697275           23:48:00         -22.5997643         -60.97910847         228.9846616           23:54:00         -22.59870416         -62.09293701         227.2587168	22:18:00	-22.60624504	-42.10257593	
22:36:00         -22.60483365         -46.07986659         241.5658554           22:42:00         -22.60436293         -47.39103627         240.9166964           22:48:00         -22.60389207         -48.69363374         240.214602           22:54:00         -22.60342109         -49.98675657         239.4550408           23:00:00         -22.60294998         -51.26939181         238.6329725           23:06:00         -22.60247874         -52.54039955         237.7427908           23:18:06         -22.60260737         -53.79849381         236.7782605           23:18:00         -22.60153587         -55.04222037         235.732451           23:24:00         -22.60106424         -56.26993127         234.5976687           23:30:00         -22.60059248         -57.47975532         233.3653889           23:36:00         -22.60012059         -58.66956451         232.0261947           23:42:00         -22.59964858         -59.83693581         230.5697275           23:48:00         -22.59917643         -60.97910847         228.9846616           23:54:00         -22.59870416         -62.09293701         227.2587168	22:24:00	-22.60577471	-43.4349511	242.7212644
22:42:00         -22.60436293         -47.39103627         240.9166964           22:48:00         -22.60389207         -48.69363374         240.214602           22:54:00         -22.60342109         -49.98675657         239.4550408           23:00:00         -22.60294998         -51.26939181         238.6329725           23:06:00         -22.60247874         -52.54039955         237.7427908           23:12:06         -22.60260757         -53.79849381         236.7782605           23:18:00         -22.60153587         -55.04222037         235.732451           23:24:00         -22.6016424         -56.26993127         234.5976687           23:30:00         -22.60059248         -57.47975532         233.3653889           23:36:00         -22.60012059         -58.66956451         232.0261947           23:42:00         -22.59964858         -59.83693581         230.5697275           23:48:00         -22.59917643         -60.97910847         228.9846616           23:54:00         -22.59870416         -62.09293701         227.2587168	22:30:00	-22.60530424	-44.76093084	242.1661552
22:48:00         -22.60389207         -48.69363374         240.214602           22:54:00         -22.60342109         -49.98675657         239.4550408           23:00:00         -22.60294998         -51.26939181         238.6329725           23:06:00         -22.60247874         -52.54039955         237.7427908           23:12:06         -22.60260737         -53.79849381         236.7782605           23:18:00         -22.60153587         -55.04222037         235.732451           23:24:00         -22.60106424         -56.26993127         234.5976687           23:30:00         -22.60059248         -57.47975532         233.3653889           23:36:00         -22.60012059         -58.66956481         232.0261947           23:42:00         -22.59964858         -59.83693581         230.5697275           23:48:00         -22.59917643         -60.97910847         228.9846616           23:54:00         -22.59870416         -62.09293701         227.2587168	22:36:00	-22.60483365	-46.07986659	241.5658554
22:54:00         -22.60342109         -49.98675657         239.4550408           23:00:00         -22.60294998         -51.26939181         238.6329725           23:06:00         -22.60247874         -52.54039955         237.7427908           23:12:06         -22.6020737         -53.79849381         286.7782605           23:18:00         -22.60153587         -55.04222037         235.732451           23:24:00         -22.60106424         -56.26993127         234.5976687           23:30:00         -22.60059248         -57.47975532         233.3653889           23:36:00         -22.60012059         -58.66956481         232.0261947           23:42:00         -22.59964858         -59.83693581         230.5697275           23:48:00         -22.59917643         -60.97910847         228.9846616           23:54:00         -22.59870416         -62.09293701         227.2587168	22:42:00	-22.60436293	-47.39103627	240.9166964
23:00:00         -22.60294998         -51.26939181         238.6329725           23:06:00         -22.60247874         -52.54039955         237.7427908           23:12:06         -22.6020757         -53.79849381         256.7782605           23:18:00         -22.60153587         -55.04222037         235.732451           23:24:00         -22.60106424         -56.26993127         234.5976687           23:30:00         -22.60059248         -57.47975532         233.3653889           23:36:00         -22.60012059         -58.66956481         232.0261947           23:42:00         -22.59964858         -59.83693581         230.5697275           23:48:00         -22.59917643         -60.97910847         228.9846616           23:54:00         -22.59870416         -62.09293701         227.2587168	22:48:00	-22.60389207	-48.69363374	240.214602
23:06:00         -22.60247874         -52.54039955         237.7427908           23:12:06         -22.60200757         -53.79849381         256.7782605           23:18:00         -22.60153587         -55.04222037         235.732451           23:24:00         -22.60106424         -56.26993127         234.5976687           23:30:00         -22.60059248         -57.47975532         233.3653889           23:36:00         -22.60012059         -58.66956451         232.0261947           23:42:00         -22.59964858         -59.83693581         230.5697275           23:48:00         -22.59917643         -60.97910847         228.9846616           23:54:00         -22.59870416         -62.09293701         227.2587168	22:54:00	-22.60342109	-49.98675657	239.4550408
23:12:00         -22.60200797         -53.79849381         236.7782605           23:18:00         -22.60153587         -55.04222037         235.732451           23:24:00         -22.60106424         -56.26993127         234.5976687           23:30:00         -22.60059248         -57.47975532         233.3653889           23:36:00         -22.60012059         -58.66956451         232.0261947           23:42:00         -22.59964858         -59.83693581         230.5697275           23:48:00         -22.59917643         -60.97910847         228.9846616           23:54:00         -22.59870416         -62.09293701         227.2587168	23:00:00	-22.60294998	-51.26939181	238.6329725
23:18:00         -22.60153587         -55.04222037         235.732451           23:24:00         -22.60106424         -56.26993127         234.5976687           23:30:00         -22.60059248         -57.47975532         233.3653889           23:36:00         -22.60012059         -58.66956451         232.0261947           23:42:00         -22.59964858         -59.83693581         230.5697275           23:48:00         -22.59917643         -60.97910847         228.9846616           23:54:00         -22.59870416         -62.09293701         227.2587168	23:06:00	-22.60247874	-52.54039955	237.7427908
23:24:00         -22.60106424         -56.26993127         234.5976687           23:30:00         -22.60059248         -57.47975532         233.3653889           23:36:00         -22.60012059         -58.66956451         232.0261947           23:42:00         -22.59964858         -59.83693581         230.5697275           23:48:00         -22.59917643         -60.97910847         228.9846616           23:54:00         -22.59870416         -62.09293701         227.2587168	23:12:00	-22.60200737	-53.79849381	
23:30:00     -22.60059248     -57.47975532     233.3653889       23:36:00     -22.60012059     -58.66956451     232.0261947       23:42:00     -22.59964858     -59.83693581     230.5697275       23:48:00     -22.59917643     -60.97910847     228.9846616       23:54:00     -22.59870416     -62.09293701     227.2587168	23:18:00	-22.60153587	-55.04222037	235.732451
23:36:00     -22.60012059     -58.66956451     232.0261947       23:42:00     -22.59964858     -59.83693581     230.5697275       23:48:00     -22.59917643     -60.97910847     228.9846616       23:54:00     -22.59870416     -62.09293701     227.2587168	23:24:00	-22.60106424	-56.26993127	234.5976687
23:42:00     -22.59964858     -59.83693581     230.5697275       23:48:00     -22.59917643     -60.97910847     228.9846616       23:54:00     -22.59870416     -62.09293701     227.2587168	23:30:00	-22.60059248	-57.47975532	233.3653889
23:48:00     -22.59917643     -60.97910847     228.9846616       23:54:00     -22.59870416     -62.09293701     227.2587168	23:36:00	-22.60012059	-58.66956451	
23:54:00 -22.59870416 -62.09293701 227.2587168	23:42:00	-22.59964858	-59.83693581	230,5697275
	23:48:00	-22.59917643	-60.97910847	228.9846616
0:00:00 -22.59823175 -63.17484083 225.3787307	23:54:00	-22.59870416	-62.09293701	227.2587168
	0:00:00	-22.59823175	-63.17484083	225.3787307

# APPENDIX C: Solar Calculations for 1 Year at Universiti Teknologi Petronas

	e (+ to N)	4.386	1/1/2011	12:00:00	-23.03227336	7:23:12	19:15:31	712.3153809	56.4401694	145.608851
	ıde (+ to E) one (+ to E)	100.979j 8	1/2/2011	12:00:00 12:00:00	-22.94909284 -22.85828946	7:23:39 7:24:05	19:16:01 19:16:31	712.3711443 712.4319571	56.43940027 56.44475527	145,3619503 145,1082277
	ime (hrs)	12:00:00	1/4/2011	12:00:00	-22.75990764	7:24:30	19:17:00	712,4977741	56.45622202	144.8477421
Year		2011	1/5/2011	12:00:00	-22.65399557	7:24:55	19:17:29	712.5685467	56.47378452	144.5805472
			1/6/2011	12:00:00 12:00:00	-22.5406051 -22.41979167	7:25:20 7:25:44	19:17:58 19:18:27	712.6442227 712.724747	56,49742309 56,52711446	144.3066923 144.0262217
1400 -			1/8/2011	12:00:00	-22.29161425	7:26:07	19:18:56	712.8100614	56.56283171	143,7391752
1000			1/9/2011	12:00:00 12:00:00	-22.15613519 -22.01342018	7:26:30 7:26:51	19:19:24 19:19:51	712,9001049 712,9948135	56.60454435 56.65221827	143.4455871 143.1454874
800		h	1/11/2011	12:00:00	-21.8635381	7:27:13	19:20:18	713.094121	56.70581582	142.8389005
600			1/12/2011	12:00:00	-21.70656098	7:27:33	19:20:45	713.1979587	56,76529574	142.5258459
400		}	1/13/2011	12:00:00 12:00:00	-21.54256382 -21.37162454	7:27:53 7:28:12	19:21:12 19:21:37	713.3062556 713.4189388	56.83061322 56.90171988	142.2063378 141.8803852
200 -			1/15/2011	12:00:00	-21.19382385	7:28:31	19:22:03	713.5359336	56.9785638	141.5479914
	26 51 76 76 126 131 201	226 251 276 301 326 356	1/16/2011	12:00:00 12:00:00	-21.00924513 -20.81797433	7:28:48 7:29:05	19:22:28 19:22:52	713.6571634 713.7825503	57.06108946 57.14923781	141.2091544 140.8638663
0:00:			1/17/2011	12:00:00	-20.62009985	7:29:21	19:23:16	713.7823303	57.24294621	140.5121134
			1/19/2011	12:00:00	-20.41571242	7:29:36	19:23:39	714.0454769	57.34214844	140,1538763
18:00:	00		1/20/2011	12:00:00 12:00:00	-20.204905 -19.98777264	7:29:50 7:30:04	19:24:01 19:24:23	714,1828548 714,3240661	57,44677473 57,55675165	139.7891292 139.4178403
12:00:	00		1/22/2011	12:00:00	-19.76441241	7:30:16	19:24:44	714.4690281	57.67200222	139.0399714
			1/23/2011	12:00:00	-19.53492322	7:30:28	19:25:05	714.6176571	57,79244578	138.6554777
6:00:	00		1/24/2011 1/25/2011	12:00:00 12:00:00	-19.29940578 -19.05796244	7:30:39 7:30:49	19:25:25 19:25:44	714.7698692 714.9255805	57.91799807 58.04857112	138.2643079 137.8664038
0:00:	00		1/26/2011	12:00:00	-18.81069709	7:30:58	19:26:03	715.0847068	58.18407332	137.4617004
1	0 200	400	1/27/2011	12:00:00 12:00:00	-18,55771507 -18,29912305	7:31:06 7:31:13	19:26:21 19:26:38	715.2471638 715.4128676	58.32440931 58.46948001	137,0501255 136,6315999
20			1/29/2011	12:00:00	-18.03502891	7:31:19	19:26:54	715.5817347	58.61918258	136,206037
30			1/30/2011	12:00:00	-17.76554167	7:31:25	19:27:10	715.7536816	58.77341039 58.932053	
20 -		}	1/31/2011 2/1/2011	12:00:00 12:00:00	-17.49077139 -17.21082904	7:31:29 7:31:33	19:27:25 19:27:39	715,9286256 716,1064846	59.0949961	135.3334153 134.8861457
10		_/ [	2/2/2011	12:00:00	-16.92582645	7:31:35	19:27:53	716.2871773	59.26212153	134,4314168
0 +	25 8 8 8 8 8 8 8 8 8 8 8 8 8 8 8 8 8 8 8	H 4 1 0 m W	2/3/2011	12:00:00 12:00:00	-16.63587618 -16.34109147	7:31:37 7:31:38	19:28:05 19:28:17	716,4706228 716,6567414	59.43330721 59.60842712	133.9691037 133.4990739
-10	~ */ * = = = = = = = = = = = = = = = = =	<u> </u>	2/5/2011	12:00:00	-16.04158614	7:31:38	19:28:29	716.8454543	59.78735127	133.0211865
-20	<i></i>		2/6/2011	12:00:00	-15,73747449	7:31:37	19:28:39	717.0366837	59.96994568	132.535293
-30 I			2/7/2011 2/8/2011	12:00:00 12:00:00	-15.42887126 -15.11589154	7:31:35 7:31:33	19:28:49 19:28:58	717.2303528 717.4263858	60.15607233 60.34558914	132.0412367 131.5388531
<u></u>			2/9/2011	12:00:00	-14,79865068	7,31,29	19:29:07	717.6247084	60.53834994	131.0279696
		ŀ	2/10/2011	12:00:00 12:00:00	-14.47726426 -14.151848	7:31:25 7:31:19	19:29:14 19:29:21	717.8252472 718.0279302	60.73420443 60.93299818	130.5084058
		t	2/12/2011	12:00:00	-13.82251771	7:31:13	19:29:27	718.2326865	61.13457257	129.442477
		-	2/13/2011 2/14/2011	12:00:00	-13.48938923	7:31:06 7:30:58	19:29:33 19:29:37	718,4394466 718,6481423	61.33876482 61.54540789	128.8957131 128.3394725
		Ì	2/15/2011	12:00:00	-13.15257837 -12.81220087	7:30:50	19:29:41	718.8587067	61.75433053	127.7735362
		[	2/16/2011	12:00:00	-12.46837234	7:30:41	19:29:45	719,0710742	61.96535724	127.1976809
			2/17/2011 2/18/2011	12:00:00 12:00:00	-12.12120825 -11.77082384	7:30:30 7:30:20	19:29:48 19:29:50	719.2851804 719.5009625	62.17830827 62.39299957	126.6116765 126.015287
			2/19/2011	12:00:00	-11.41733411	7:30:08	19:29:51	719,7183587	62.60924288	125.4082709
		Į	2/20/2011 2/21/2011	12:00:00 12:00:00	-11,06085378 -10,70149727	7:29:55 7:29:42	19:29:52 19:29:52	719.9373086 720.1577533	62.82684562 63.04561101	124.7903824 124.1613714
		ŀ	2/22/2011	12:00:00		7:29:29	19:29:51	720.3796347		123.520984
		ļ	2/23/2011	12:00:00	-9.974611575	7:29:14	19:29:50	720.6028964	63.48582139	
		ŀ	2/24/2011 2/25/2011	12:00:00 12:00:00			19:29:49 19:29:46	720.8274829 721.0533401	63.70685175 63.92821557	
		1	2/26/2011	12:00:00	-8.865550863	7:28:27	19:29:44	721.2804148	64.14969531	120.8405434
			2/27/2011 2/28/2011	12:00:00 12:00:00	-8.491318954 -8.115000832	7:28:10 7:27:52	19:29:40 19:29:36	721.5086551 721.7380102	64.3710694 64.59211241	
		l	3/1/2011	12:00:00	-7.736707558	7:27:34	19:29:32	721.9684303	64.81259515	118.6982026
			3/2/2011 3/3/2011	12:00:00 12:00:00	-7.356549707 -6,974637356	7:27:15 7:26:56	19:29:27 19:29:22	722.1998664 722.4322709	65.03228472 65,25094477	
		ł	3/4/2011	12:00:00		7:26:36	19:29:16	722.6655967	65.46833558	
		[	3/5/2011	12:00:00		7:26:16	19:29:10	722.8997977	65.6842143	
		ł	3/6/2011	12:00:00 12:00:00		7:25:55 7:25:34	19:29:04 19:28:57	723.1348288 723.3706453	65.89833516	114.8567541
			3/8/2011	12:00:00	-5.04257521	7:25:13	19:28:49	723.6072037	66.32030721	113.2204525
		}	3/9/2011 3/10/2011	12:00:00 12:00:00	-4.652418937 -4.261264396	7:24:51 7:24:29	19:28:42 19:28:34	723,8444608 724,0823741	66,52765471 66,73223766	112.3802594 111.525211
		Ì	3/11/2011	12:00:00	-3.869217569	7:24:06	19:28:25	724,3209018		
		Ī	3/12/2011	12:00:00			19:28:16	724.5600025		
		ŀ	3/13/2011 3/14/2011	12:00:00 12:00:00		7:23:20 7:22:56	19:28:08 19:27:58	724.7996353 725.0397597	67.32683644 67.51779599	
		l	3/15/2011	12:00:00	-2.29420953	7:22:32	19:27:49	725.2803356	67.70470781	107,0252239
			3/16/2011 3/17/2011	12:00:00 12:00:00		7:22:08 7:21:44	19:27:39 19:27:29	725.5213231 725.7626827		
		i .	ars #4911	14:00:00	-1.2040/06/8	7.21;44	17.41.29	123,7020021	1 rin'n'n's 1703	1 143.1440240

	· · · · · · · · ·			i			i
3/18/2011	12:00:00	-1.108704024	7:21:19	19:27:19	726,0043749 726,2463605	68.23861699	104.146723
3/19/2011	12:00:00 12:00:00	-0.71327517 -0.317886028	7:20:54 7:20:29	19:27:09 19:26:59	726,4886003	68.40681069 68.56970837	103.1583298 102.1559342
3/21/2011	12:00:00	0.077362113	7:20:04	19:26:48	726,731055	68,72707232	101.1398853
3/22/2011	12:00:00	0.472368384	7:19:39	19:26:38	726.9736857	68.8786707	100.1105905
3/23/2011	12.00.00	0.867032317	7:19:14	19:26:27	727.2164528	69.02427853	99.06851731
3/24/2011	12:00:00	1.261253839	7:18:49	19:26:16	727.459317	69.16367853	98.01419456
3/25/2011	12:00:00	1.654933258	7:18:23	19:26:05	727,7022387	69.29666213	
3/26/2011	12:00:00	2.047971251	7:17:58	19:25:54	727.945178	69.42303038 69.54259496	95.87122795 94.78395478
3/27/2011	12:00:00 12:00:00	2.440268853 2.831727445	7:17:32 7:17:07	19:25:44 19:25:33	728.1880947 728.4309483	69.54239496	93.68717259
3/29/2011	12:00:00	3.222248742	7:16:42	19:25:22	728.6736977	69.76061844	92.58172075
3/30/2011	12:00:00	3.611734784	7:16:16	19:25:11	728.9163015	69.85876217	91.46849735
3/31/2011	12:00:00	4.000087923	7:15:51	19:25:00	729.1587178	69.94947362	90,34845658
4/1/2011	12:00:00	4.387210814	7:15:26	19:24:50	729.4009041	70.03263128	89.22260548
4/2/2011	12.00.00	4,773006402	7;15:01	19:24:39	729.6428172	70.10812945	88.092
4/3/2011	12:00:00	5,157377917	7:14:36	19:24:29	729.8844133	70.17587898	
4/4/2011 4/5/2011	12:00:00 12:00:00	5.540228861 5.921463002	7:14:11 7:13:46	19:24:19 19:24:08	730.1256479 730.3664755	70.23580784 70.28786165	85.82096637 84.68285087
4/6/2011	12:00:00	6.300984364	7:13:22	19:23:58	730,6068502	70.33200409	83.54459445
4/7/2011	12:00:00	6,678697223	7:12:58	19:23:49	730.8467249	70.36821718	82,40741853
4/8/2011	12:00:00	7.054506098	7:12:34	19:23:39	731,0860517	70,39650147	81,27255856
4/9/2011	12:00:00	7.428315747	7:12:10	19:23:30	731.3247818	70.41687614	80.14125704
4/10/2011	12:00:00	7.800031163	7:11:47	19:23:20	731.5628653	70.42937889	79.01475632
4/11/2011	12:00:00	8.169557569	7:11:24	19:23:12	731.8002515	70.43406583	77.89429146
4/12/2011	12:00:00	8.536800417	7:11:01	19:23:03	732.0368883 732.2727227	70.43101116 70.42030677	76.7810832 75.67633108
4/13/2011 4/14/2011	12:00:00 12:00:00	8.901665388 9.264058386	7:10:38 7:10:16	19:22:55 19:22:46	732.5077006	70.42030677	75.67633108
4/15/2011	12:00:00	9.623885547	7:09:54	19:22:39	732.7417666	70,37640169	73.49684851
4/16/2011	12:00:00	9.981053237	7:09:33	19:22:31	732.9748643	70.34346816	
4/17/2011	12:00:00	10,33546805	7:09:12	19:22:24	733.2069357	70.30341775	71.36477731
4/18/2011	12:00:00	10.68703684	7:08:51	19:22:17	733.437922	70.25642128	70.31912191
4/19/2011	12:00:00	11.03566667	7:08:31	19:22:11	733,6677629	70,20266291	69.28833859
4/20/2011	12:00:00	11.3812649	7:08:11	19:22:05	733.8963967	70.14233911	68,27332123
4/21/2011	12:00:00	11.72373911	7:07:52	19:21:59	734.1237607 734.3497906	70.07565771 70.00283689	67,27490429 66,2938608
4/22/2011	12:00:00	12.06299719 12.39894729	7:07:33 7:07:14	19:21:54 19:21:49	734,5744209	69.92410407	65.330901
4/24/2011	12:00:00	12.73149789	7:06:56	19:21:44	734,7975848	69.83969493	
4/25/2011	12:00:00	13.06055775	7:06:39	19:21:40	735.019214	69.74985237	
4/26/2011	12:00:00	13,386036	7:06:22	19:21:36	735.2392392	69.65482547	62.55667239
4/27/2011	12:00:00	13,7078421	7:06:06	19:21:33	735.4575894	69.55486852	
4/28/2011		14.02588589	7:05:50	19:21:30	735,6741925	69.45024006	
4/29/2011	-	14.34007762 14.65032795	7:05:35 7:05:20	19:21:28 19:21:26	735.888975 736.1018622	69.34120194 69.22801849	
4/30/2011 5/1/2011	12:00:00	14.956548	7:05:06	19:21:25	736.3127782	69.11095564	
5/2/2011		15,25864936	7:04:53	19:21:24	736.5216458	68.99028017	
5/3/2011	12:00:00	15.55654414	7:04:40	19:21:24	736,7283865	68.86625896	56,80735816
5/4/2011	12:00:00	15.85014497	7:04:28	19:21:24	736,9329208	68.73915835	56.07251791
5/5/2011		16.13936509	7:04:16	19:21:24	737.135168	68,6092435	
5/6/2011	12:00:00	16.42411832	7:04:05	19:21:25 19:21:27	737,3350465	68.47677779	54.66861196 53.9994905
5/7/2011	12:00:00 12:00:00	16.70431914 16.97988273	7:03:55 7:03:45	19:21:27	737.5324735 737.7273655	68.34202235 68.20523559	
5/9/2011		17.250725	7:03:36	19:21:31	737.9196378	68.06667274	
5/10/2011		17.51676261		19:21:34			-
5/11/2011	12:00:00	17.77791308	7:03:20	19:21:37	738,2959818	67.78522177	51.53963874
5/12/2011		18.03409477		19:21:41	738.4798807	67.64282522	
5/13/2011		18.28522695					
5/14/2011		18.53122988 18.77202483			738.8386966 739.0134379		
5/15/2011		18,77202483 19.00753412		19:21:56 19:22:02			
5/17/2011	<del></del>	19.23768122		19:22:08			
5/18/2011	<u>.                                      </u>	19.46239077	7:02:44	19:22:15	739,5179367	66.77982722	48.04029387
5/19/2011	12:00:00	19,68158865					
5/20/2011		19.89520201	7:02:39			66.4941832	
5/21/2011		20.1031594 20,30539074				<del></del>	
5/22/2011		20,30539074					
5/24/2011		20,69240246					
5/25/2011				19:23:14	740.5687554	65.79987605	45.48947626
5/26/2011							****
5/27/2011							
5/28/2011		21,39480143					
5/29/2011		21.55511999 21.7092101			<del></del>	65.27668807 65.15173972	
5/31/2011		21.85701713					
6/1/2011							
6/2/2011							
6/3/2011	12:00:00	22.26222398			741.6214001	64.67972197	
6/4/2011							
6/5/2011							
6/6/2011	12:00:00	22.60911628	7:03:42	19:25:35	741.8889198	64.35853976	43.02805017

	10.00.00	00 F11 (00000)	7 00 col	10.05.40	T41 0500540	C4 05000000	40.01040440
6/7/2011	12:00:00	22.71158839	7:03:50	19:25:48	741.9682549	64.25837239	42.91942449
6/8/2011	12:00:00	22,80741756	7:03;59	19:26:02	742.0425762	64.16183374	42.82442302
6/9/2011	12:00:00	22.89656922	7:04:09	19;26:15	742.1118313	64.06902604	42.74280856
6/10/2011	12:00:00	22.97901127	7:04:18	19:26:29	742.1759714	63.98004695	42.67435102
6/11/2011	12:00:00	23.05471416	7:04:29	19:26:43	742.234951	63.89498957	42.61882744
6/12/2011	12:00:00	23,12365084	7:04:39	19:26:57	742.2887282	63.81394252	42.57602218
6/13/2011	12:00:00	23.18579686	7:04:50	19:27:10	742.3372647	63.73698998	42,54572688
6/14/2011	12:00:00	23.2411304	7:05:01	19:27:24	742,380526	63,66421176	42.52774059
6/15/2011	12:00:00	23,28963226	7:05:13	19:27:38	742,4184814	63.59568329	42.52186981
6/16/2011	12:00:00	23.3312859	7:05:25	19:27:52	742.451104	63,53147573	42.52792845
6/17/2011	12:00:00	23.36607749	7:05:37	19:28:05	742.4783711	63.47165597	42.54573796
6/18/2011	12:00:00	23.39399589	7:05:49	19:28:19	742.5002639	63.41628667	42.57512728
6/19/2011	12:00:00	23.41503266	7:06:02	19:28:33	742.5167675	63.36542631	42.61593287
6/20/2011	12:00:00	23.42918212	7:06:14	19:28:46	742.5278715	63.31912923	42.66799876
6/21/2011	12:00:00	23.43644129	7:06:27	19:28:59	742.5335693	63.27744564	42.73117652
6/22/2011	12:00:00	23.43680997	7:06:40	19:29:12	742.5338587	63,24042169	42.80532529
6/23/2011	12:00:00	23.43029066	7:06:53	19:29:25	742.5287416	63.20809945	42.8903118
6/24/2011	12:00:00	23,41688859	7:07:07	19:29:38	742.5182238	63.18051698	42.98601038
6/25/2011	12:00:00	23,39661174	7:07:20	19:29:50	742.5023157	63.1577083	43.09230297
6/26/2011	12:00:00	23.36947079	7:07:33	19:30:02	742,4810315	63,1397035	43.20907918
6/27/2011	12:00:00	23,3354791	7:07:47	19:30:14	742.4543895	63.12652865	43.33623625
6/28/2011	12:00:00	23.29465273	7:08:00	19:30:26	742.4224121	63.11820592	43,47367915
6/29/2011	12:00:00	23.24701038	7:08:14	19:30:37	742,3851257	63.1147535	43.62132056
6/30/2011	12:00:00	23.19257338	7:08:27	19:30:47	742.3425605	63.1161857	43,77908097
7/1/2011	12:00:00	23.13136567	7:08:40	19:30:58	742,2947506	63.12251288	43.94688867
7/2/2011	12:00:00	23.06341372	7:08:53	19:30:38	742,2417338	63,13374152	44,12467985
7/3/2011	12:00:00	22.98874657	7:09:06	19:31:08	742.1835516	63.14987417	44.31239863
7/4/2011	12:00:00	22,98874657	7:09:06	19:31:17	742.120249	63.17090949	44.50999716
					742.0518743	63.19684224	44,71743568
7/5/2011	12:00:00	22.81939519 22.72478128	7:09:32	19:31:35			
7/6/2011	12:00:00		7:09:45	19:31:43	741,9784794	63,22766324	44,93468259
7/7/2011	12:00:00	22,62359274	7:09:57	19:31:51	741.900119	63.26335941	45.16171456
7/8/2011	12:00:00	22.51587061	7:10:09	19:31:58	741.8168513	63,30391374	45.39851665
7/9/2011	12:00:00	22.40165819	7:10:21	19:32:05	741.7287369	63.34930525	45.64508234
7/10/2011	12:00:00	22.28100096	7:10:33	19:32:11	741.6358397	63.39950902	45.90141375
7/11/2011	12:00:00	22.15394658	7:10:44	19:32:16	741.5382258	63.45449611	46.16752164
7/12/2011	12:00:00	22.02054479	7:10:55	19:32:21	741.435964	63.51423361	46.44342565
7/13/2011	12:00:00	21.88084735	7:11:06	19:32:26	741.3291254	63.57868452	46.72915433
7/14/2011	12:00:00	21,73490802	7:11:16	19:32:29	741.2177833	63.64780782	47.02474535
7/15/2011	12:00:00	21.58278244	7:11:26	19:32:33	741.102013	63,72155836	47.33024562
7/16/2011	12:00:00	21,42452815	7:11:36	19:32:35	740.9818915	63.79988683	47.64571139
7/17/2011	12:00:00	21.26020443	7:11:45	19:32:37	740.8574978	63.88273975	47.97120848
7/18/2011	12:00:00	21.08987231	7:11:54	19:32:38	740,7289123	63,97005943	48,30681236
7/19/2011	12:00:00	20.9135945	7:12:03	19:32:39	740,5962167	64,06178387	48.65260833
7/20/2011	12:00:00	20.73143528	7:12:11	19:32:39	740,4594941	64.15784676	49.00869168
7/21/2011	12:00:00	20.54346048	7:12:19	19:32:38	740.3188287	64.25817737	49,37516781
7/22/2011	12:00:00	20.34973741	7:12:26	19;32:36	740.1743056	64.36270056	49,75215243
7/23/2011	12:00:00	20,15033479	7:12:33	19;32:34	740.0260105	64.47133667	50,13977163
7/24/2011	12:00:00	19.94532268	7:12:39	19:32:31	739.87403	64.58400145	50.53816207
7/25/2011	12:00:00	19,73477244	7:12:45	19:32:28	739,7184513	64.70060602	50.9474711
7/26/2011	12:00:00	19.51875665	7:12:50	19:32:24	739.5593616	64.82105677	51.36785686
7/27/2011	12:00:00	-	7:12:55	19:32:19	739,3968486	64.94525529	51.79948837
7/28/2011	12:00:00	19.07062453	7:12:59	19:32:13	739.2310001	65.07309831	52.24254566
7/29/2011	12:00:00	18.83865896	7:13:03	19:32:07	739.0619038	65,20447758	52,6972198
7/30/2011		18.60152925	7:13:06	19:32:00	738.8896475	65.33927981	53.16371293
- 10 4 (D.D. I.	10.00.00	10.00001001	= 10.00	10.01.50	700 7140104	45 (BB00/60	50 (4000000
9/1/2011			7:13:09	19:31:32		65.47738037	54.13302023
8/1/2011 8/2/2011			7:13:11 7:13:13	19:31:43 19:31:34			54.63629408
8/3/2011			7:13:13			65.91027069	
8/4/2011			7:13:14			66.06030519	
8/4/2011			7:13:15			66.21297165	
8/6/2011			7:13:15			66.36811877	56.77939415
8/7/2011			7:13:14			66.52558944 66.68522057	57.34903342
8/8/2011			7:13:13				57.93279858
8/9/2011			7:13:11		737.0122562	66.84684308	
8/10/2011			7:13:08			67.01028172	
8/11/2011			7:13:05	19:29:42		67.17535502	59,77195467
8/12/2011						67.34187516	
8/13/2011			7:12:58			67.50964792	
8/14/2011			7:12:53			67.67847257	61.74973661
8/15/2011			7:12:49			67.84814183	62.44137601
8/16/2011			7:12:43			68,01844175	63.14977887
8/17/2011	<del></del>		7:12:37			68.18915174	
8/18/2011			7:12:31	19:27:39		68.36004446	
8/19/2011			7:12:24			68.53088587	65.3790202
8/20/2011						68.7014352	66.15791364
8/21/2011	12:00:00		7:12:09	19:26:37	734.4701269	68.87144499	66.95526578
8/22/2011	12:00:00	11.91000999	7:12:01	19:26:16	734.2477633	69.04066116	67.7713932
8/23/2011		11.57376263	7:11:53	19:25:54	734.0240945	69.20882311	68.60659861
8/24/2011			7:11:44			69.37566383	
8/25/2011						69.5409101	70.33536492
8/26/2011						69.70428269	*************

<u> </u>				·			·
8/27/2011	12:00:00	10.19915925	7:11:15	19:24:22	733.1175883	69.86549663	72.14357821
8/28/2011 8/29/2011	12:00:00 12:00:00	9.848548334 9.495331187	7:11:04 7:10:54	19:23:58 19:23:33	732.888298 732.6580552	70.02426157 70.18028212	73.07798522 74.03279403
8/30/2011	12:00:00	9.139596904	7:10:34	19:23:08	732.4269144	70.33325835	75.00810439
8/31/2011	12:00:00	8,781434693	7:10:31	19:22:43	732.1949286	70,48288631	76.00396912
9/1/2011	12:00:00	8.420933878	7:10:19	19:22:17	731.9621499	70.62885859	77.02038899
9/2/2011	12:00:00	8.058183898	7:10:07	19:21:51	731.7286291	70.77086508	78.05730759
9/3/2011	12:00:00	7.693274307	7:09:55	19:21:25	731,4944158	70.90859366	79.1146062
9/4/2011	12:00:00	7.326294785	7:09:43	19:20:58	731.2595589	71.0417311	80.1920986
9/5/2011 9/6/2011	12:00:00 12:00:00	6.957335135 6.586485296	7:09:30 7:09:17	19:20:32 19:20:04	731,0241057 730,7881031	71,169964 71,29297977	81 28952611 82 40655275
9/7/2011	12:00:00	6.213835345	7:09:17	19:19:37	730.5515966	71.41046782	83.54276081
9/8/2011	12:00:00	5.83947551	7:08:51	19:19:10	730.3146309	71.52212066	84,6976467
9/9/2011	12:00:00	5.463496175	7:08:37	19:18:42	730.07725	71.62763526	85.87061745
9/10/2011	12:00:00	5.085987893	7:08:24	19:18:14	729.8394967	71.72671433	87.06098782
9/11/2011	12:00:00	4.707041394	7:08:10	19:17:46	729.6014135	71.81906777	88.26797808
9/12/2011	12:00:00	4.326747598	7:07:56	19:17:18	729.3630417	71.9044141	89.49071284
9/13/2011	12:00:00	3,945197628	7:07:42	19:16:49	729.1244222	71.98248194	90.72822064
9/14/2011 9/15/2011	12:00:00 12:00:00	3.562482819 3.178694737	7:07:28 7:07:14	19:16:21 19:15:53	728.8855951 728,6466	72.05301155 72.11575633	91.9794348 93.24319529
9/16/2011	12:00:00	2,793925185	7:07:00	19:15:24	728.4074759	72.17048431	94.51825186
9/17/2011	12:00:00	2,408266226	7:06:45	19:14:55	728.1682614	72.21697962	95.80326841
9/18/2011	12:00:00	2.021810189	7:06:31	19:14:27	727.9289944	72,25504389	97.09682859
9/19/2011	12:00:00	1.634649691	7:06:17	19:13:58	727.6897127	72.28449758	98.39744261
9/20/2011	12:00:00	1.246877646	7:06:03	19:13:30	727.4504537	72.30518118	99.70355526
9/21/2011	12:00:00	0,858587287	7:05:49	19:13:01	727.2112543	72.31695632	101.0135549
9/22/2011	12:00:00	0.469872173	7:05:35	19:12:33	726,9721513	72.3197067	102.3257838
9/23/2011	12.00:00 12.00:00	0.080826212 -0.308456327	7:05:21 7:05:07	19:12:05 19:11:36	726.7331814 726.4943811	72.31333893 72.29778312	103.6385482 104.9501309
9/25/2011	12:00:00	-0.697880798	7:04:53	19:11:08	726.2557867	72.27799331	106.2588022
9/26/2011	12:00:00	-1,087352163	7:04:39	19:10:40	726.0174346	72.23894773	107.5628323
9/27/2011	12:00:00	-1.476774977	7:04:26	19:10:13	725,7793613	72.19564885	108.860504
9/28/2011	12:00:00	-1.86605337	7:04:12	19:09:45	725.5416031	72.14312322	110.1501237
9/29/2011	12:00:00	-2.255091038	7:03:59	19:09:18	725.3041968	72,08142116	111,4300336
9/30/2011	12:00:00	-2,643791225	7:03:46	19:08:51	725.0671791	72.01061619	112.6986224
10/1/2011	12:00:00	-3.032056709	7:03:34	19:08:24	724.8305871	71,93080438	113.9543356
10/2/2011	12:00:00 12:00:00	-3.419789791 -3.806892279	7:03:21 7:03:09	19:07:57 19:07:31	724.594458 724.3588296	71.84210347	115.1956843 116.4212537
10/4/2011	12:00:00	-4.193265481	7:02:58	19:07:05	724.12374	71.63860768	117.62971
10/5/2011	12:00:00	-4.578810189	7:02:46	19:06:39	723.8892277	71,52414719	118.819806
10/6/2011	12:00:00	-4,963426671	7:02:35	19:06:14	723.6553317	71.40146386	119,9903856
10/7/2011	12:00:00	-5.347014661	7:02:24	19:05:49	723.4220916	71.27076685	121.1403875
10/8/2011	12:00:00	-5.72947335	7:02:14	19:05:25	723.1895476	71,13227962	122.2688468
10/9/2011	12:00:00	-6.110701379	7:02:04	19:05:01	722,9577406	70.98623855	123.3748962
10/10/2011 10/11/2011	12:00:00 12:00:00	-6.490596832 -6.869057233	7:01:54 7:01:45	19:04:38 19:04:15	722.7267121 722.4965045	70.83289151 70.67249645	124,4577656 125,5167814
10/12/2011	12:00:00	-7.245979539	7:01:36	19:03:52	722,2671609	70,50532009	126.5513639
10/13/2011	12:00:00	-7,621260141	7:01:28	19:03:30	722.0387252	70.33163653	127,5610252
10/14/2011	12:00:00	:7.994794859	7:01:20	19:03:09	721.8112423	70.15172603	128.5453653
10/15/2011	12:00:00	-8.366478946	7:01:13	19:02:48	721.584758	69.9658738	129.504068
10/16/2011	12:00:00	-8.736207092	7:01:06	19:02:27	721.3593192	69.77436885	130,4368973
10/17/2011	12:00:00	-9.103873421	7:01:00	19:02:08	721.1349736	69.57750296	131.3436919
10/18/2011	12:00:00 12:00:00	-9.469371504 -9.832594366	7:00:54	19:01:49	720,91177 720,6897586	69.37556969	132.2243605
10/20/2011	12:00:00	-10.19343449	7:00:49 7:00:44	19:01:30 19:01:12	720.4689904	69.16886344 68.95767871	133.0788769 133.907275
10/21/2011	12:00:00	-10.55178384	7:00:40	19:00:55	720.2495177	68.74230928	134.7096431
10/22/2011	12:00:00	-10.90753387	7:00:37	19:00:39	720.0313939	68.52304758	135.4861199
10/23/2011	12:00:00	-11.26057552	7:00:34	19:00:23	719.8146739	68,3001841	136.2368886
10/24/2011	12:00:00	-11,61079929	7:00:32	19:00:08	719.5 <del>99</del> 4136	68.07400685	136.962173
10/25/2011	12:00:00	-11,9580952	7:00:31	18:59:54	719.3856703	67,84480089	137.6622325
10/26/2011	12:00:00 12:00:00	-12.30235285 -12.64346143	7:00:30 7:00:30	18:59:41 18:59:28	719.1735025 718.9629701	67.61284796 67.37842611	138.3373581
10/28/2011	12:00:00	-12.98130978	7:00:30	18:59:16	718.7541344	67.14180943	138,9878685 139,6141058
10/29/2011	12:00:00	-13.31578638	7:00:32	18:59:05	718.5470578	66.90326779	140.2164326
10/30/2011	12:00:00	-13.64677942	7:00:34	18:58:55	718.3418044	66.66306667	140.7952287
10/31/2011	12:00:00	-13.97417681	7:00:37	18:58:46	718.1384392	66.42146694	141,3508875
11/1/2011	12:00:00	-14.29786626	7:00:41	18:58:37	717.937029	66.17872479	141.8838142
11/2/2011	12:00:00	-14.61773529	7:00:45	18:58:29	717.7376416	65.93509162	142.3944225
11/3/2011 11/4/2011	12:00:00 12:00:00	-14.93367129 -15.24556157	7:00:50 7:00:56	18:58:23 18:58:17	717.5403463 717.3452136	65.69081394 65.44613335	142,8831328
11/5/2011	12:00:00	-15.55329344	7:00:36	18:58:17	717.1523154	65.2012865	143.35037 143.7965618
11/6/2011	12:00:00	-15.85675422	7:01:10	18:58:08	716.9617246	64.95650512	144.222137
11/7/2011	12:00:00	-16.15583134	7:01:18	18:58:05	716.7735156	64.71201594	144.6275239
11/8/2011	12:00:00	-16.45041241	7:01:27	18:58:03	716.5877639	64.46804081	145,0131493
11/9/2011	12:00:00	-16.74038524	7:01:37	18:58:01	716.404546	64.22479663	145.3794371
11/10/2011	12:00:00	-17,02563797	7:01:48	18.58.01	716,2239395	63,98249548	145.7268075
11/11/2011	12:00:00	-17,30605911	7:01:59	18:58:02	716.0460232	63.74134456	146.055676
11/12/2011	12:00:00	-17.58153765	7:02:11	18:58:03	715.8708766	63.50154634	146.3664527
11/13/2011	12:00:00 12:00:00	-17.85196309 -18.11722558	7:02:24 7:02:37	18:58:06 18:58:09	715.6985802 715.5292152	63.26329853 63.02679416	146.6595419 146.9353411
	12:00:00	-18.37721598	7:02:52	18:58:13	715.3628637	62,79222165	147,1942409
11/15/2011	[2:00:00]						

					_		
11/16/2011	12:00:00	-18.63182597	7:03:07	18:58:19	715.1996081	62.55976484	147.4366244
11/17/2011	12:00:00	-18.88094813	7:03:23	18:58:25	715.0395317	62.32960305	147,662867
11/18/2011	12:00:00	-19.12447603	7:03:39	18:58:32	714.8827177	62.10191114	147.8733364
11/19/2011	12:00:00	-19.36230436	7:03:57	18:58:40	714.7292501	61,87685955	148.0683917
11/20/2011	12:00:00	-19.59432901	7:04:15	18:58:49	714.5792127	61.65461436	148.2483841
11/21/2011	12:00:00	-19.8204472	7:04:34	18:58:59	714,4326895	61.43533732	148.4136561
11/22/2011	12.00.00	-20.04055753	7:04:53	18:59:10	714.2897643	61,2191859	148,564542
11/23/2011	12:00:00	-20.25456018	7:05:13	18:59:22	714.1505208	61.00631336	148.7013673
11/24/2011	12:00:00	-20.46235695	7:05:34	18:59:35	714.0150422	60,79686874	148,8244493
11/25/2011	12:00:00	-20.66385139	7:05:56	18:59:49	713.8834111	60,59099691	148.9340966
11/26/2011	12:00:00	-20.85894894	7:06:18	19:00:03	713.7557097	60,38883864	149.0306094
11/27/2011	12:00:00	-21.04755701	7:06:41	19:00:18	713.6320191	60.19053056	149.1142794
11/28/2011	12:00:00	-21.22958513	7:07:04	19:00:35	713,5124194	59.99620524	149.1853903
11/29/2011	12:00:00	-21.40494504	7:07:28	19:00:52	713.3969897	59.80599121	149.2442173
11/30/2011	12:00:00	-21.57355083	7:07:52	19:01:10	713.2858074	59.62001294	149.2910276
12/1/2011	12:00:00	-21.73531902	7:08:17	19:01:28	713.1789487	59,4383909	149.3260803
12/2/2011	12:00:00	-21.89016872	7:08:43	19:01:48	713.076488	59.26124155	149.3496268
12/3/2011	12:00:00	-22.03802171	7:09:09	19:02:08	712,9784979	59.08867736	149.3619105
12/4/2011	12:00:00	-22.17880259	7:09:36	19:02:29	712,8850487	58.92080682	149.3631674
12/5/2011	12:00:00	-22.31243885	7:10:03	19:02:50	712,7962089	58,75773446	149.3536259
12/6/2011	12:00:00	-22.43886099	7:10:30	19:03:13	712.7120442	58.59956084	149,3335071
12/7/2011	12:00:00	-22.55800265	7:10:58	19:03:36	712.6326179	58.44638254	149.3030249
12/8/2011	12:00:00	-22.66980069	7:11:26	19:03:59	712.5579908	58.29829223	149.262386
12/9/2011	12:00:00	-22.77419531	7:11:54	19:04:24	712,4882203	58.15537859	149.2117904
12/10/2011	12:00:00	-22.87113011	7:12:23	19:04:48	712.4233613	58.01772639	149.1514313
12/11/2011	12:00:00	-22.96055223	7:12:52	19:05:14	712,3634652	57.88541641	149.0814952
12/12/2011	12:00:00	-23.0424124	7:13:21	19:05:40	712.3085801	57.75852554	149.0021621
12/13/2011	12:00:00	-23,11666504	7;13;51	19:06:06	712.2587507	57.6371267	148.9136058
12/14/2011	12:00:00	-23.18326833	7:14:20	19:06:33	712,2140179	57.52128888	148.8159937
12/15/2011	12:00:00 12:00:00	-23.24218429 -23.29337885	7:14:50	19:07:00 19:07:28	712.1744192	57.41107714	148,7094874
12/16/2011	12:00:00		7:15:20 7:15:50		712.1399881	57.30655261	148.5942423
12/17/2011	12:00:00	-23.33682188 -23.37248729	7:15:50	19:07:56 19:08:25	712.110754 712.0867424	57,2077725	148.4704083
12/19/2011	12:00:00	-23,40035303	7:16:20	19:08:54	712.067975	57.1147901 57.02765479	148.1975437
12/20/2011	12:00:00	-23,42040117	7:17:20	19:09:23	712.0544688	56.94641204	148.0487848
12/21/2011	12:00:00	-23.4326179	7:17:50	19:09:52	712.0344688	56.87110344	147.8919801
12/22/2011	12:00:00	-23.43699359	7:17:30	19:10:22	712.048237	56.80176667	147.7272521
12/23/2011	12:00:00	-23.43059339	7:18:49	19:10:52	712,0456272	56,73843557	147.7272321
12/24/2011	12:00:00	-23.42220418	7:19:19	19:11:22	712,0430272	56.68114009	147.3744903
12/25/2011	12:00:00	-23 40304074	7:19:48	19:11:52	712.0661645	56,62990635	147.1866761
12/26/2011	12:00:00	-23.37603957	7:20:17	19:12:22	712.0843503	56,58475661	146.9913777
12/27/2011	12:00:00	-23.34121196	7:20:46	19:12:52	712.1077989	56.54570935	146.7886926
12/28/2011	12:00:00	-23,29857338	7:21:15	19:13:23	712.1364933	56.51277922	146.5787135
12/29/2011	12:00:00	-23.24814342	7:21:43	19:13:53	712.1704125	56.48597708	146.3615284
12/30/2011	12:00:00	-23.18994579	7:22:11	19:14:23	712.2095312	56.46531006	146.1372203
12/31/2011	12:00:00	-23.12400825	7:22:38	19:14:54	712.2538205	56,45078149	145.9058679
1/1/2012	12:00:00	-23.05036259	7:23:05	19.15.24	712.3032469	56.44239099	145.6675449
.,.,,,,,,,,,,,,,,,,,,,,,,,,,,,,,,,,,,,,	.2.00.00	20.00001071	,,,,,,,,	-2.12.27	· ************************************	JJ.474J/J//	1.3.00,3443

# M51660L

# APPENDIX D: M51660L

#### SERVO MOTOR CONTROL FOR RADIO CONTROL

#### **ESCRIPTION**

e M51660L is a semiconductor integrated circuit for use in servo stor control in radio control applications.

used in a 14-pin molded plastic zig-zag inline package (ZIP), the 51660L contributes to the miniaturization of the set.

e built-in voltage regulating circuit, and the differential mparator used in the comparator circuit provide the M51660L th extremely stable power supply voltage fluctuation aracteristics and temperature change characteristics.

#### **EATURES**

Excellent power supply and temperature stability Simple setting of dead band


Includes protection circuit for continuous "H" level input

#### **PPLICATION**

gital proportional system for radio control, and servo motor ntrol circuit, etc.

#### **ECOMMENDED OPERATING CONDITIONS**

Supply voltage range3.5 -	7∨
Rated supply voltage 4.	8V



#### **3LOCK DIAGRAM** Supply (4.8V) GND Vcc External PNP transistor drive (1) Output Control 6 Output (1) Flip-flop 5 logic Input 4 circuit circuit (10) Output (2) External PNP transistor drive (2) Voltage One-shot Pulse Regulated voltage output regulating multivibrator stretcher circuit Timing Timing Servo position Error pulse Stretcher voltage input capacitance resistor output input

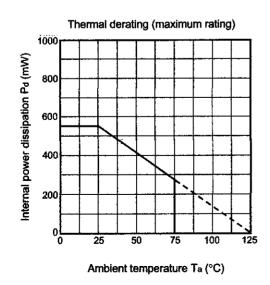
# **3SOLUTE MAXIMUM RATINGS** (Ta = 25°C, unless otherwise noted)

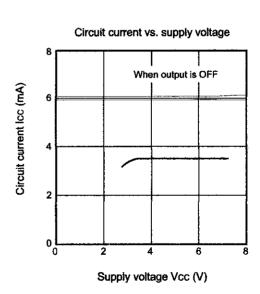
Symbol	Parameter	Conditions	Ratings	Unit
CC	Supply voltage		7.5	V
SINK	Output sink current		500	mA
SOURSE	Output source current		200	mA
d	Power dissipation		550	mW
θ	Thermal derating range	Ta ≥ 25°C	5.5	mW/°C
opr	Operating temperature		-20 <b>-</b> +75	°C
stg	Storage temperature range		-40 +125	°C

# **ECTRICAL CHARACTERISTICS** (Ta = 25°C and Vcc = 4.8V, unless otherwise noted)

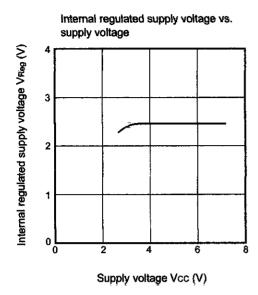
		<b>T</b>		Limits		11-:4
iymboi	Parameter	Test conditions	Min.	Тур.	Max.	Unit
••••		When output is OFF		3.5	5	A
)C	Circuit current	When output is ON		20		mA
,	O (   2)	Io sink = 100mA		0.1	0.2	v
OL.	Output voltage "L"	lo sink = 400mA		0.4	0.7	] v
ОН	Output voltage "H"	Io source = 100mA	3.4	3.8		V
	External PNP transistor		30			mA
NP	Drive current		30			IIIA
Reg	Internal regulated supply voltage		2.3	2.45	2.6	V
₹eg	Internal regulated supply output current				3.0	mA
DB	Minimum dead band width	R <sub>DB</sub> = 510Ω, Cs = $0.1\mu$ F			1.5	μs

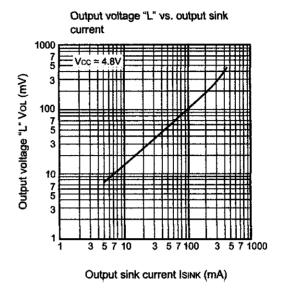
# 'PICAL CHARACTERISTICS (Ta = 25°C, unless otherwise noted)



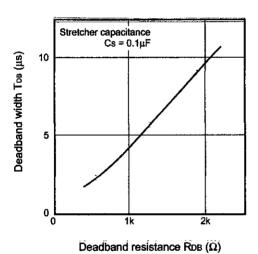


## SERVO MOTOR CONTROL FOR RADIO CONTROL



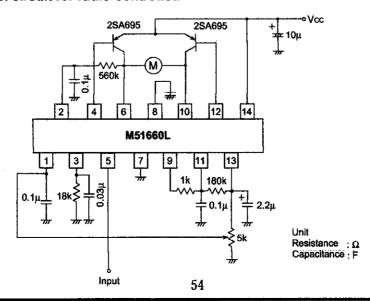


Deadband width vs. deadband resistance



#### PPLICATION EXAMPLE

# Servo motor control circuit for radio-controlled



#### SERVO MOTOR CONTROL FOR RADIO CONTROL

# **ICHNICAL APPLICATION NOTES N DESCRIPTION**

#### Servo Position Voltage Input Pin (Pin 1)

Connect the potentiometer terminal for position detection that follows the output axis. Compare this voltage with the voltage of the triangular wave of pin 2 and drive the motor. A capacitor of approximately  $0.1\mu F$  should be connected for noise prevention.

#### Timing Capacitor Pin (Pin 2)

Connect a capacitor that will generate a triangular wave by constant current charging. A typical value is 0.1µF. Also connect a feedback resister from the output here:

#### Timing Resistor (Pin 3)

Connect a resistor that will determine the value of the constant current of pin ②. A resistor of  $18k\Omega$  will yield a current of 1.0mA. A capacitor of approximately  $0.03\mu F$  should be connected in parallel with the resistor to increase stability.

#### External PNP Transistor Drive ① (Pin ④)

Connect to the base of the external PNP transistor.

#### Input Pin (Pin 6)

Operate with a positive pulse of peak value 3V or greater.

#### Output () Pin (Pin (6))

Connect a feedback resistor between this pin and pin (2).

#### Ground (pins (7) and (8))

#### Error Pulse Output pin (Pin (9))

Connect a resistor between this pin and pin (f). The dead band will change according to the value of this resistor.

## Output ② pin (Pin ⑩)

This is the output @pin.

#### . Stretcher Input Pin (Pin 🛈)

Connect the capacitor and resistor of the pulse stretcher section.

#### . External PNP Transistor Drive @ (Pin @)

Connect to the base of the external PNP transistor.

#### Regulated Voltage Output Pin (Pin (3))

This is the output of the internal regulated supply voltage. Make connections from this pin to a potentiometer or pulse stretcher resistor. Connect a capacitor of approximately  $2.2\mu F$  for stability:

#### . Supply Voltage (Pin (4))

The supply voltage exhibits uniform characteristics from 3.5V to 7V. Connect a capacitor of approximately  $10\mu F.$ 

APPENDIX E: GANTT CHART

Activity/Week							Seme	Semester 1						
•	1	2	3	4	5	9	7	œ	6	10	11	12	13	41
Topic Selection														
Preliminary Research														
Preliminary Report														
Seminar														
Project Work														
Progress Report														
Interim Report														
Oral Presentation														

Activity/Week			-					Seme	Semester 2							
	1	2	3	4	S	9	7	œ	6	10 11	11	12	13 14	14	15	16
Project Work																
Progress Report																
Draft Report																
Final Report (Soft)																
Technical Paper																
Viva																
Final Report																